

<b>Property Information</b>		Request Information	<b>Update Information</b>		
File#:	BS-X01693-4696425257	Requested Date: 07/17/2024	Update Requested:		
Owner:	MICHELLE OQUENDO	Branch:	Requested By:		
Address 1:	15 ANN CT	Date Completed:	Update Completed:		
Address 2:		# of Jurisdiction(s):			
City, State Zip	: TINTON FALLS, NJ	# of Parcel(s):			

**Notes** CODE VIOLATIONS Per Borough of Tinton Falls Zoning Department there are no Code Violation cases on this property. Collector: Borough of Tinton Falls Payable Address: 556 Tinton Ave, Tinton Falls, NJ 07724 Business# 732-542-3400 PERMITS Per Borough of Tinton Falls Department of Building there are no Open/Pending/Expired permit on this property Collector: Borough of Tinton Falls Payable Address: 556 Tinton Ave, Tinton Falls, NJ 07724 Business# 732-542-3400 SPECIAL ASSESSMENTS Per Borough of Tinton Falls Tax Collector there are no Special Assessments/liens on the property Collector: Borough of Tinton Falls Payable Address: 556 Tinton Ave, Tinton Falls, NJ 07724 Business# 732-542-3400

BS-X01693-4696425257

DEMOLITION

NO



UTILITIES WATER

Account #: N/A Payment Status: N/A Status: Pvt & Non Lienable

Amount: N/A Good Thru: N/A Account Active: N/A

Collector: New Jersey American Water

Payable Address: 1 Water Street, Camden, NJ 08102

Business # 800-272-1325

UNABLE TO PROVIDE INFORMATION TO THIRD PARTIES. HOMEOWNERS AUTHORIZATION

REQUIRED.

**SEWER** 

Account #: 799-0 Payment Status: Paid Status: Pvt & Lienable Amount: \$0.00 Good Thru: NA Account Active: Yes

Collector: Borough of Tinton Falls Sewer Utilities

Payable Address: 556 Tinton Avenue Tinton Falls, NJ 07724

Business # 732-542-3400

Garbage:

Garbage bills are included in the Real Estate Property taxes.

OPRS Home Contact Us FAQs

Tax Board ▶ Sales Data

DATE			COUNTY		DISTRICT			
	03/05/04		MONMOUTH		1349 TINTON	FALLS		
		DEED REC	GISTRATION			R.T.F.		
BOOK PAGE DEED DATE		DATE RECORDED	R.T. FEE	PRICE	EXEMPT			
8315	8315 8322 09/17/03			1215.8	236000			
G R A N T O R	TORCHIA, KAR 15 ANN ( TINTON, N	COURT	G R A N T E		JENDO, MICHELLE L 15 ANN COURT DN FALLS, NJ 0772			
	TAX MAP & LIST DES			PROPERTY	/ CLASSIFICATION			
BLOCK		23.01 15	CLASS	2				
LOT		CL. 4 TYPE						
QUAL			CONDO	Υ				
			ASSESSED VALUE					
YEAR AME AS DEED	LAND		BUILDINGS		TOTA	AL		
2003	35000		76300		111300			
PROPERTY LOCATION					FLOOR AREA YEAR BUI			
		15 ANN COURT			0	0		
		REMARKS:			RATI	:0:		
					47.:	16		
		ADDI	TIONAL BLOCKS/LOTS					
BLOCK	LOT QUAL	LAND		BUILDINGS		TOTAL		
		0		0		0		
	0			0	0			
		0		0		0		
		0		0		0		
		0		0		0		
NONU	SABLE CODE				SERIAL NO.			
		I	I		7602001			

Terms of Use Rel 2022-1

26/08/2024, 10:06 SDL Portal

## Tinton Falls Borough | 15 ANN COURT

23.01 15 - Residential

Last Updated: 12/20/2022 2:53 PM

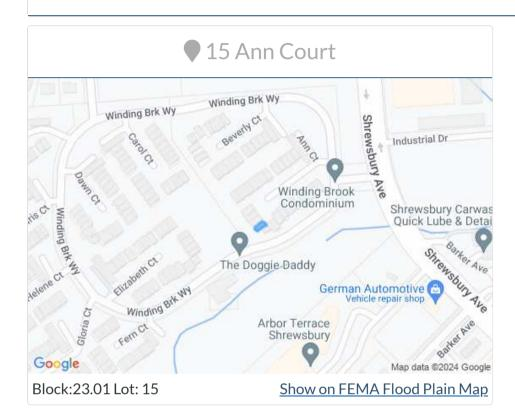


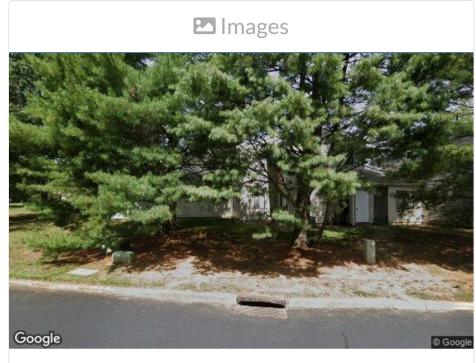
Block: 23.01 Lot: 15

Residential

Section Summary







★ Location				
Street	15 Ann Court			
City	Tinton Falls			
Zip	07724			
Block	23.01			
Lot	15			
Qualifier				

<b>E</b> Details				
Building	CONDO			
Land	WINDING BROOK			
Acreage	acres <sup>2</sup>			
Property Class	2 - Residential			
Last Sale Price	\$236000			
Last Sale Date	9/17/2003			

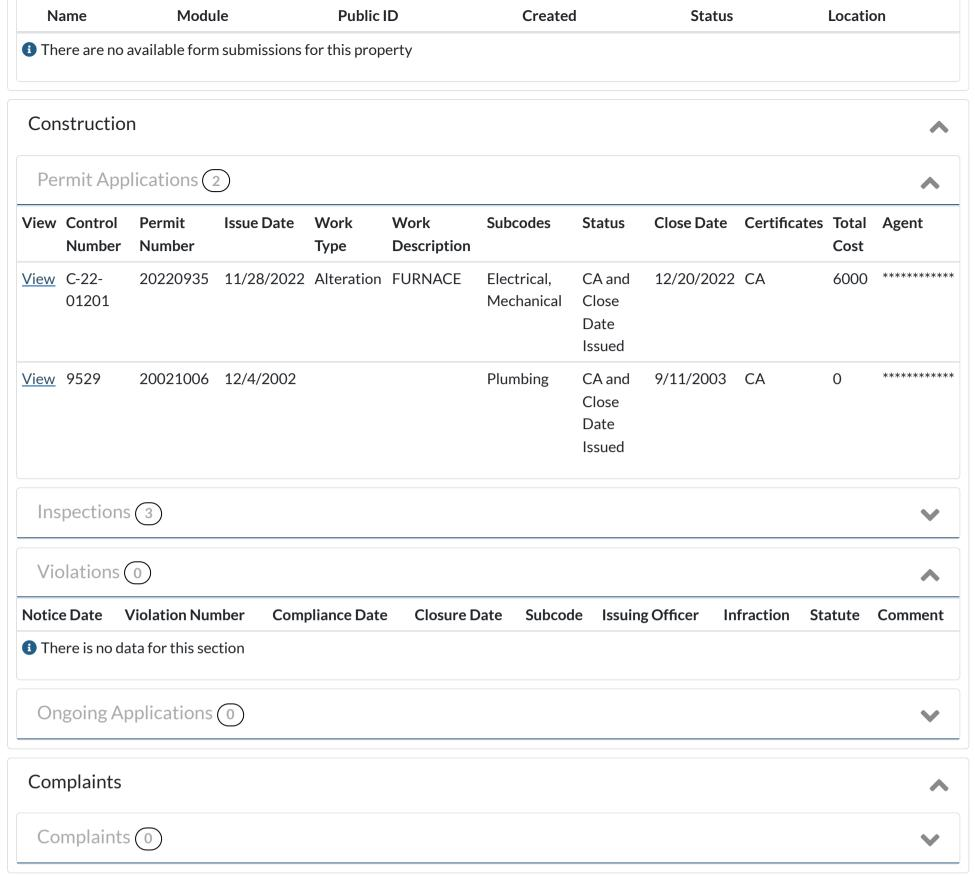
<b>■</b> GeoAreas		
Ward		
Zoning	R-4	
DPW District		
Historic		
Census		

	Owner
Name	********
Address	304 Third Street
City, State	Eatontown , NJ
Zip Code	07724

Assessed Valuation				
Land	\$185000			
Improvements	\$179900			
Total	\$364900			



26/08/2024, 10:06 SDL Portal



<sup>1</sup> Every effort has been made to offer the most current and correct information possible. Original records may differ from the information on these pages. Verification of information on source documents is recommended.

26/08/2024, 10:09 WIPP



Utility Account:	799-0
Block/Lot/Qual:	23.01 15.
Property Location:	15 ANN COURT
Service Location:	15 ANN COURT
Owner Name/Address:	O'QUENDO, MICHELLE
	304 THIRD STREET
	EATONTOWN, NJ 07724

Sewer

Make a P	Payment	View Current Bill	Project Interest	Last Pa	yment: 04/01/	24			
Current Cl	harges:								
Service	<b>Due Date</b>	Billed	Balance	Interest	<b>Total Due</b>	Status	Reading	<b>Read Date</b>	Usage
Sewer	04/01/2024	200.00	0.00	0.00	0.00	PAID			
Total		200.00	0.00	0.00	0.00				
Prior Paid	Charges:								
Service	<b>Due Date</b>	Billed	Balance	Interest	<b>Total Due</b>	Status	Reading	<b>Read Date</b>	Usage
Sewer	10/01/2023	200.00	0.00	0.00	0.00	PAID			
Sewer	04/01/2023	200.00	0.00	0.00	0.00	PAID			
Sewer	10/01/2022	94.75	0.00	0.00	0.00	PAID			
Total		494.75	0.00	0.00	0.00				

**Return to Home**