

Property Information		Request Inform	ation	Update Information	
File#:	BS-X01693-1447650260	Requested Date:	07/17/2024	Update Requested:	
Owner:	DONNA HAIGH	Branch:		Requested By:	
Address 1:	2 CIRCLE DR	Date Completed:	08/01/2024	Update Completed:	
Address 2:		# of Jurisdiction(s)	:		
City, State Zip: WAREHAM, MA		# of Parcel(s):	1		

	Notes
CODE VIOLATIONS	Per Town of Wareham Department of Zoning there are no Code Violation cases on this property.
	Collector: Town of Wareham Department of Zoning Payable: 1073 Main St, Wareham, MA 02571 PH: 508-291-3100
	UNABLE TO PROVIDE DOCUMENTATION TO THIRD PARTIES. VERBAL INFO ACQUIRED
PERMITS	 Per Town of Wareham Building Department there Open & Expired Permits on this Property Expired Permit 1. Permit #: B-19-341 Permit: Building Permit DOI: 05/21/2019
	Open Permit 1. Permit#: 19937 Permit: Historic Permits DOI: 09/03/2008
	2. Permit #: 29304 Permit: Historic Permits DOI: 07/16/2008
	Collector: Town of Wareham Building Department Payable: 1073 Main St, Wareham, MA 02571 PH: 508-291-3100
SPECIAL ASSESSMENTS	Per Town of Wareham Tax Collector there are no Special Assessments/liens on the property.
	Collector: Town of Wareham tax Collector Payable: 54 Marion Rd # 5, Wareham, MA 02571 PH: 508-291-3150
	UNABLE TO PROVIDE DOCUMENTATION TO THIRD PARTIES. VERBAL INFO ACQUIRED
DEMOLITION	NO



WATER Account #: 8450 Payment Status: Due Status: Pvt & Lenable Amount: \$157.27 Good Thru: 09/01/2024 Account Active: YES Collector: Town of Wareham Water Department Payable Address: 2550 Cranberry Hwy, Wareham, MA 02571 Business # (508) 295-0450

UNABLE TO PROVIDE DOCUMENTATION TO THIRD PARTIES. VERBAL INFO ACQUIRED

SEWER Account #: 739628 Payment Status: Due Status: Pvt & Lenable Amount: \$350.61 Good Thru: 08/15/2024 Account Active: Yes Collector: Town of Wareham Sewerage Department Payable Address: 6 Tony's Ln, Wareham, MA 02571 Business # (508) 295-6144

UNABLE TO PROVIDE DOCUMENTATION TO THIRD PARTIES. VERBAL INFO ACQUIRED

GARBAGE GARBAGE PRIVATE HAULER WITH LIEN STATUS AND BALANCE UNKNOWN

2 CIRCLE DR

Location	2 CIRCLE DR	Mblu	50/C 2/ 26/ /
Acct#		Owner	HAIGH DONNA M
Assessment	\$242,700	Appraisal	\$242,700
PID	6836	Building Count	1

Current Value

Appraisal						
Valuation Year Improvements Land Total						
2024	\$163,700	\$79,000	\$242,700			
	Assessment					
Valuation Year Improvements Land Total						
2024	\$163,700	\$79,000	\$242,700			

Owner of Record

Owner	HAIGH DONNA M	Sale Price	\$178,000
Co-Owner		Certificate	
Address	2 CIRCLE DR	Book & Page	33369/0091
	WAREHAM, MA 02571	Sale Date	09/18/2006
		Instrument	1G

Ownership History

Ownership History							
Owner Sale Price Certificate Book & Page Instrument Sale Date							
HAIGH DONNA M	\$178,000		33369/0091	1G	09/18/2006		
ROMA ERNEST V TRUSTEE OF THE	\$0		15200/0241	1A	05/28/1997		
ROMA ERNEST V	\$25,100		15038/0311	1A	03/19/1997		
ROMA ERNEST V & JOHN J TRUSTEE	\$0		9362/0172		09/20/1989		

Building Information

Year Built:	1940			
Living Area:	462			
Replacement Cost:	\$224,98 ⁻	7		
Building Percent Good:	70			
Replacement Cost				
Less Depreciation:	\$157,50	0		
Building Attributes				
Field		Description		
Style:		Bungalow		
Style: Model		Bungalow Residential		
-				

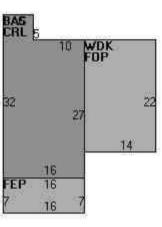
Occupancy	1
Exterior Wall 1	Vinyl Siding
Exterior Wall 2	Wood Shingle
Roof Structure:	Gable/Hip
Roof Cover	Asphalt Shing
Interior Wall 1	Panel
Interior Wall 2	
Interior Flr 1	Linoleum
Interior Flr 2	
Heat Fuel	Gas
Heat Type:	Forced Hot Air
АС Туре:	None
Total Bedrooms:	2 Bedrooms
Total Bthrms:	1
Total Half Baths:	0
Total Xtra Fixtrs:	
Total Rooms:	4 Rooms
Bath Style:	Average
Kitchen Style:	Average
# of Fireplaces	
Fireplace Type	
Finish Bsmt SF	
Fin Bsmt Qual	
Num Park	
Fireplaces	
Fndtn Cndtn	
Basement	

Building Photo



(https://images.vgsi.com/photos2/WarehamMAPhotos//\00\03\82\34.jpg)

Building Layout



(https://images.vgsi.com/photos2/WarehamMAPhotos//Sketches/6836_683

Building Sub-Areas (sq ft)			<u>Legend</u>
Code	Description	Gross Area	Living Area
BAS	First Floor	462	462
CRL	Crawl Space	462	0
FEP	Enclosed Porch	112	0
FOP	Open Porch	308	0
WDK	Deck, Wood	308	0
		1,652	462

Extra Features

Extra Features	Legend
No Data for Extra Features	

Land

Land Use		Land Line Valuation	
Use Code	1010	Size (Acres)	0.07
Description	SINGLE FAMILY	Frontage	0
Zone	R30	Depth	0
Neighborhood	0060	Assessed Value	\$79,000
Alt Land Appr	No	Appraised Value	\$79,000
Category			

Outbuildings





►

Code	Description	Sub Code	Sub Description	Size	Value	Bldg #
PAT1	PATIO			100.00 S.F.	\$500	1
SHD1	SHED/FRAME			176.00 S.F.	\$1,300	1
WDK	WOOD DECK			294.00 S.F.	\$4,400	1

Valuation History

	Appraisal		
Valuation Year	Improvements	Land	Total
2024	\$163,700	\$79,000	\$242,700
2023	\$143,600	\$71,800	\$215,400
2022	\$110,500	\$71,800	\$182,300

	Assessment		
Valuation Year	Improvements	Land	Total
2024	\$163,700	\$79,000	\$242,700
2023	\$143,600	\$71,800	\$215,400
2022	\$110,500	\$71,800	\$182,300

(c) 2024 Vision Government Solutions, Inc. All rights reserved.

Building Permit

B-19-341

Applicant Donna Haigh	2 C WAF Vie	CIRCLE DR REHAM, MA 02571 ew location details ocations/69273)	+ T River	Minot Forest Wildland Thist- Great Ne Conservat Area
Created May 21, 2019	Status Active	Expires Jun 12, 2020	Map data © Open	nStreetMa Powered by Esri (https://www.esri.com/)
Details Files	(5)			
Verification of	Did you update any o previous screen? *	f the property owner informat	ion on the	Documents
Property Owner	 Is the name of the Cl	JRRENT owner displayed on th " below on the left to view the	-	Building Permit Issued Jun 12, 2019
	screen.) *		previous	
	Was the property pur	chased in the last 12 months?	* 0	
	Is this property locat Condominium? *	ed within a Mobile Home Park	or part of a	
Permit Type/	Permit Type *	Work Type *		
Building Information	Residential			
	Building Type *			

Project Information --

--

Does the scope of work required ANY DIGGING of ANY KIND? (I.E. digging for foundations, sono tubes, digging for sheds or pools, etc.) *

For NEW CONSTRUCTION & ADDITIONS, please list details of construction. (Example: Two Story Colonial, 3 bedroom, 2 1/2 bath, one car garage, etc.)

Applications for ** MOBILE HOMES** please add the street address within the park prior to description below. (Example: 1234 Doolittle Ln - Strip and Reroof) --

DETAILED Description of Proposed Work *

Estimated Project Cost (Labor & Materials) (Do not include the dollar symbol [\$].) *

2,000

Type of Proposed Work *ProjectAlterations05/28

Projected Start Date 05/28/2019

Is the property located in a flood zone? *

--

Flood Zone (To be determined by Bldg. Dept.)

--

Are you working with an
Engineer? *Are you working with an
Architect? *YesNo

Did you obtain ZBA Approval? *

--

Is the Homeowner applying for the permit and/or performing the work? (Select YES if you are the Homeowner completing this application. Select NO if you are a Contractor, Architect or Engineer completing this application.) ***PERMITS FOR COMMERCIAL PROPERTIES CANNOT BE PULLED BY A HOMEOWNER*** *

Yes

An Owner who obtains a building permit to do his/her own work, or an owner who hires an unregistered contractor (not registered in the Home Improvement Contractor (HIC) Program), will not have access to the arbitration program or guaranty fund under M.G.L. c. 142A. Other important information on the HIC Program can be found at www.mass.gov/oca Information on the Construction Supervisor License can be found at www.mass.gov/dps (Check box to agree) *

 \checkmark

A homeowner is defined as a person or persons who own a parcel of land on which he or she resides or intends to reside, on which there is, or is intended to be, a one or two family dwelling, attached or detached structures to such use and/ or farm structures. A person who constructs more than one home in a two year period shall not be considered a homeowner. I hereby certify that I am a homeowner according to the above definition and I will assume full responsibility for the work described in the attached building permit. I will assure conformance with the applicable sections of the Massachusetts Building Code, Town of Wareham Zoning by-laws, and any other law, rule, or regulation. *

\checkmark

By checking this box, I acknowledge that I have received the Homeowners Guide to the HIC Program as well as a listing of Work Requiring a Home Improvement Contractor (HIC) Registration or Construction Supervisor License (CSL) for Existing Owner Occupied 1- to 4-Family Dwellings. This information can be accessed through the links listed below. * ---

Homeowners Guide to the HIC Program (https://www.mass.gov/doc/homeowners-guide-to-the-hicprogram/download)

Check if your work requires an HIC or CSL License (https://www.mass.gov/doc/check-if-your-work-requiresan-hic-or-csl/download)

By checking this box, I acknowledge and understand, as the applicant of this building permit, that I am responsible to obtain all approvals, as applicable, from the other departments within the Town of Wareham that relate to the scope of work listed on this application. I further acknowledge that the Town of Wareham Inspectional Services/Building Department is NOT responsible to obtain these approvals on my behalf. Therefore, I assume all responsibility for this application and acknowledge that the granting of a building permit does not constitute an approval from other departments not in connection with the permitting process through M.G.L and/or 780 CMR, Mass Building Code. Examples of departments not in connection with the permitting process through M.G.L and/or Mass Building Code are, but are not limited to: Board of Health, Conservation, Sewer, etc. *

BY SUBMITTING THIS APPLICATION I DO HEREBY CERTIFY THAT I AM THE OWNER OF RECORD OF THE ABOVE CAPTIONED PROPERTY AND I HAVE AUTHORIZED THE WORK DESCRIBED IN THIS APPLICATION. I HEREBY AUTHORIZE THE PEOPLE NAMED IN THIS APPLICATION TO ACT AS MY AGENTS IN MATTERS CONCERNING THIS DESCRIBED WORK. I HEREBY CERTIFY UNDER THE PAINS AND PENALTIES OF PERJURY THAT ALL STATEMENTS MADE HEREIN ARE TRUE AND ACCURATE.

Alteration Types - Please select	Above Ground Pool	Deck
all the apply	Doors 	Fireplace/Chimney
	In Ground Pool	Retaining Wall
	Roofing 	Siding
	Shed 	Solar (Roof Top or Ground Mounted)

Weatherization \

--

--

Windows

--

Wood/Pellet Stove **MANUFACTURERS SPECS ON STOVE MUST BE UPLOADED TO APPLICATION**

Site & Construction Information Current Use: Select use that currently applies. **Single Family homes, please select Residential R-3.*** *

One-Family

Proposed Used One Family Frontage (ft) 68.1 Sewage Disposal Syst City	em	Lot Area (sq ft) 3,070 Water Supply Public Construction Type 5B	
Registered Professional Engineer	Name Charles W Mailing Ad PO Box 13 Mattapois	dress	Company Name Charles W. Mello, P.E. Cosulting Engineer Phone # 508-758-9225 Email
	Area of Res Expiration 	sponsibility Date	Registration #
What Happens Next?	attachme 2.) After ti	next page, please upl nts and then submit y he application has been	our application en submitted, it will be

reviewed by an inspector for approval.

3.) Once approved, you will be notified that you can now pay the fee. You can pay online by debit or credit card. Checks or money orders are accepted at the Inspectional Services Department. NO CASH PAYMENTS ARE ACCEPTED

4.) Once the inspector reviews and approves the application, you'll receive a link to download your permit via email and can begin work.

Please note: Permits are non-refundable and nontransferable. ***Work Completed without Permit: Triple Fee.***

Our office hours are: Monday, Wednesday & Thursday: 7:45 am – 5:30 pm • Tuesday 7:45 am – 6:00 pm • Friday: OFFICE CLOSED. Office closed daily from 12:30 pm -1:30 pm for lunch. The Inspectional Services Department can be reached at: 508-291-3100 ext 3190.

Inspection Scheduling & Information 1.) You MUST call the morning you wish to schedule the inspection and speak with the inspector directly. Inspection

requests are scheduled for the same day the request is made. Inspections are NOT scheduled in advance.

2.) Inspection requests MUST be CALLED IN and scheduled directly with the inspector. Inspection requests will NOT be accepted or scheduled online or via email.

3.) When scheduling an inspection, please be sure to reference either the job address or permit number.

4.) Building inspections are performed Monday-Thursday. To request an inspection, you must call the inspector and speak to him directly between the hours of 8:00 am – 10:00 am. Inspections may only be called in by the person who pulled the permit.

Town of Wareham

Your Profile

Sign Up (/sign-up)

Your Records (/dashboard/records)

Resources

Search for Records (/search)

Claim a Record (/claimRecord)

Employee Login (https://warehamma.workflow.op

Portal powered by **OpenGov**

Historic Permits

19937

Created Sep 3, 2008

Status Active Expires --



Details Files (0)

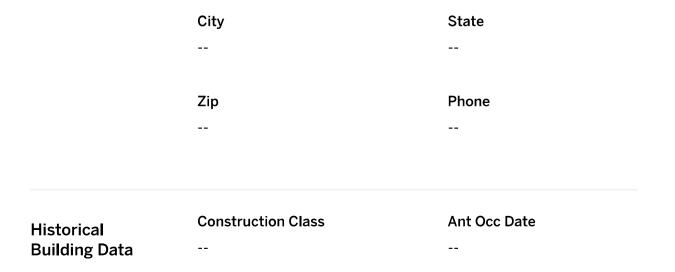
Details Fil	es (U)		
Historical	Name	DBA	Documents
Applicant Data	HAIGH DONNA		
	Address Line 1	Address Line 2	No documents have been
	2 CIRCLE DRIVE WAREHAM, MA		issued
		City	
	State	Zip	
	DI	_	
	Phone	Fax	
	(508)441-2136		
		Fmoil	
	Cell	Email	

Name

--

Address Line 1

--



30/07/2024, 12:47

24, 12.47		Record 19937 - ViewFoint Cloud
Sewer	Water	
Work Category	Use Group	
Occ Load		

Historical	Name	DBA
Contractor Data		
	Address Line 1	Address Line 2
	City	State
	Zip	Phone
	F	0
	Fax 	Cell
	Email	License Info
		0
	License Type	License No
	 License Issue Date	 License Expiration Date

Historical Electrical Data	Service 	Amps
	Volts	No Meters
	SRE No	

--

Historical Permit Data File No BEM-2009-000392 **Tracking No** 08-6539/R-09-146F

Sub Date 09/03/2008

Permit Type Building

Permit No BP-2008-1118 **Status** Permit Issued

Work Description

Job Site No

https://warehamma.portal.opengov.com/records/20043

30/07/2024, 12:47

)24, 12:47		Record 19937 - ViewPoint Cloud
DECK- FLOOD ZONE VE17	JS-2009-000392	
Work Area	Work Catagony	
	Work Category	
2 CIRCLE DR	Deck	
Proposed Use	Plans Submitted	
Residential-	0	
Plan Submission Date	Job Site Name	
Approved By	Approval Date	
Issue Date	Expiration Date	
09/03/2008		
Ammended Date	Home Owner	
	0	
Signed Off By	Insurance Info	
0	0	
Plan Filed	Work to Start	
0	09/03/2008	
Estimated Cost	Dig Safe	
2000.00		
LCBY	LCDATE	
GeoTMS Conversion	10/04/2013	
Comment	Text2	
fbGov PermitNum: R-09-	Deck	
146F		
registeredHICAddress: ,	State Code Edition	
autoID: 18079 Map: 50C2		
Lot: 26		

Historical Approvals

Historical Conditions				
Historical Electrical Details				
Historical Fees	Fee ID	Invoice No	Туре	
	13023	INV-2009-000346	Converted Fee	

Historical Gas Fittings						
Historical Inspections						
Historical Misc. Fixtures						
Historical Payments	Receipt NO	Fee ID	Account No			
	REC-2014-001361	13023	HAIGH DONNA	A		
Historical Plumbing Fixtures						
			Yc	our Profile		Resources
Town of Wareham			ign Up (/sign-up) our Records		Search for Records (/search)	
				/dashboard/reco	rds)	Claim a Record (/claimRecord)

Employee Login (https://warehamma.workflow.op

Historic Permits

29304

Created Jul 16, 2008

Status Active Expires --



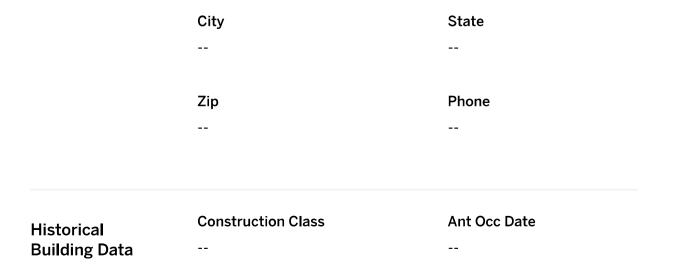
Details Files (0)

Details Fil	es (0)		
listorical	Name	DBA	Documents
pplicant ata	HAIGH DONNA		
	Address Line 1	Address Line 2	No documents have been
	2 CIRCLE DRIVE WAREHAM, MA		issued
		City	
	State	Zip	
	Dhana	F	
	Phone	Fax	
	(508)441-2136		
	Cell	Email	
	Cell	Linan	

Name --

Address Line 1

--



01/08/2024, 14:08

|--|

Sewer	Water	
Work Category	Use Group	
Occ Load		

Historical Contractor Data	Name 	DBA
	Address Line 1 	Address Line 2
	City 	State
	Zip 	Phone
	Fax	Cell
	Email	License Info O
	License Type	License No
	License Issue Date	License Expiration Date

Historical Electrical Data	Service	Amps
	Volts	No Meters
	SRE No	

Historical Permit Data File No BEM-2009-000171 **Tracking No** 08-6302/R-09-044F

Sub Date 07/16/2008

--

Permit Type Building

Permit No BP-2008-0896 **Status** Permit Issued

Work Description

Job Site No

https://warehamma.portal.opengov.com/records/29410

01/08/2024, 14:08

l, 14:08	
REROOF 10 SQ'S	JS-2009-000171
Work Area	Work Category
2 CIRCLE DR	Roof

Job Site Name

Approval Date

Expiration Date

Home Owner

Insurance Info

--

--

--

0

0

Dig Safe

--

Proposed UsePlans SubmittedResidential-O

Plan Submission Date

Approved By

Issue Date 07/16/2008

Ammended Date

Signed Off By

Plan Filed	Work to Start
0	07/16/2008

Estimated Cost 1000.00

LCBY	LCDATE
GeoTMS Conversion	10/04/2013

Comment	Text2
fbGov PermitNum: R-09-	Roof
044F	
registered UCA debress	
registeredHICAddress: ,	State Code Edition
autoID: 17842 Map: 50C2	State Code Edition

Historical Approvals

Historical Conditions				
Historical Electrical Details				
Historical Fees	Fee ID	Invoice No	Туре	
	12812	INV-2009-000136	Converted Fee	

Historical Gas Fittings						
Historical Inspections						
Historical Misc. Fixtures						
Historical Payments	Receipt NO	Fee ID	Account No			
	REC-2014-001152	12812	HAIGH DONNA			
Historical Plumbing Fixtures						
			You	ur Profile		Resources
Town of Wareham			gn Up (/sign-up) ur Records		Search for Records (/search)	
				dashboard/recor	ds)	Claim a Record (/claimRecord)

Employee Login (https://warehamma.workflow.op