

Property Information		Request Inform	ation	Update Information		
File#:	BS-X01693-7767796797	Requested Date:	07/17/2024	Update Requested:		
Owner:	ERIN DUTRA	Branch:		Requested By:		
Address 1:	417 HILLMAN ST	Date Completed:		Update Completed:		
Address 2:		# of Jurisdiction(s):	:			
City, State Zip	: NEW BEDFORD, MA	# of Parcel(s):	1			

Notes

CODE VIOLATIONS Per City of New Bedford Department of Zoning there are no Code Violation cases on this property.

Collector: City of New Bedford

Payable: 133 William Street New Bedford, MA 02740

Business# (508) 979-1540

UNABLE TO PROVIDE DOCUMENTATION TO THIRD PARTIES. VERBAL INFO ACQUIRED

PERMITS Per City of New Bedford Building Department There is an Open Permit On this Property.

1. Permit#: 88364

Permit: Building Permit

Collector: City of New Bedford

Payable: 133 William Street New Bedford, MA 02740

Business# (508) 979-1540

SPECIAL ASSESSMENTS Per City of New Bedford Tax Collector there are no Special Assessments/liens on the property.

Collector: City of New Bedford

Payable: 133 William Street New Bedford, MA 02740

Business# (508) 979-1430

UNABLE TO PROVIDE DOCUMENTATION TO THIRD PARTIES. VERBAL INFO ACQUIRED

DEMOLITION NO

UTILITIES WATER & SEWER

Account #: 1009481-404449 Payment Status: Due Status: Pvt & Lienable Amount: \$124.28 Good Thru: 08/13/2024 Account Active: Yes

Collector: City of New Bedford Department of Public Works Payable Address: 1105 Shawmut Ave. New Bedford MA 02746

Business # 508-979-1550

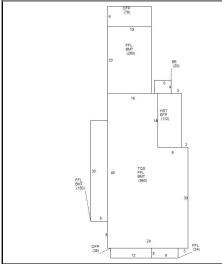
GARBAGE

GARBAGE PRIVATE HAULER WITH LIEN STATUS AND BALANCE UNKNOWN

CAI Property CardCity of New Bedford, MA



GENERAL PROPERTY INFORMATION	BUILDING EXTERIOR		
LOCATION: 417 HILLMAN ST	BUILDING STYLE: 2 FAMILY		
ACRES: 0.2012	UNITS: 2		
PARCEL ID: 056 0148	YEAR BUILT: 1898		
LAND USE CODE: Two Fam	FRAME: Wood		
CONDO COMPLEX:	EXTERIOR WALL COVER: Asbestos		
OWNER: DUTRA ERIN K	ROOF STYLE: Gable		
CO - OWNER:	ROOF COVER: Asphalt		
MAILING ADDRESS: 417 HILLMAN STREET	BUILDING INTERIOR		
NEW BEDFORD, MA 02740	INTERIOR WALL: Plaster		
ZONING: RA	FLOOR COVER: Hardwood		
PATRIOT ACCOUNT #: 8460	HEAT TYPE: Radiators		
SALE INFORMATION	FUEL TYPE: Oil		
SALE DATE: 12/6/2006	PERCENT A/C: False		
BOOK & PAGE: 8441-135	# OF ROOMS: 11		
SALE PRICE: \$100	# OF BEDROOMS: 5		
SALE DESCRIPTION: CONVENIENCE	# OF FULL BATHS: 2		
SELLER: DUTRA ERIN K	# OF HALF BATHS: 0		
PRINCIPAL BUILDING AREAS	# OF ADDITIONAL FIXTURES: 0		
GROSS BUILDING AREA: 4,082 sq. ft.	# OF KITCHENS: 2		
FINISHED BUILDING AREA: 2,288 sq. ft.	# OF FIREPLACES: 0		
BASEMENT AREA: 1,370 sq. ft.	# OF METAL FIREPLACES: 0		
# OF PRINCIPAL BUILDINGS: 1	# OF BASEMENT GARAGES: 0		
ASSESSED VALUES			
LAND: 107,300			
YARD: 8,300			
BUILDING: 228,200			
TOTAL: \$343,800			
SKETCH	РНОТО		



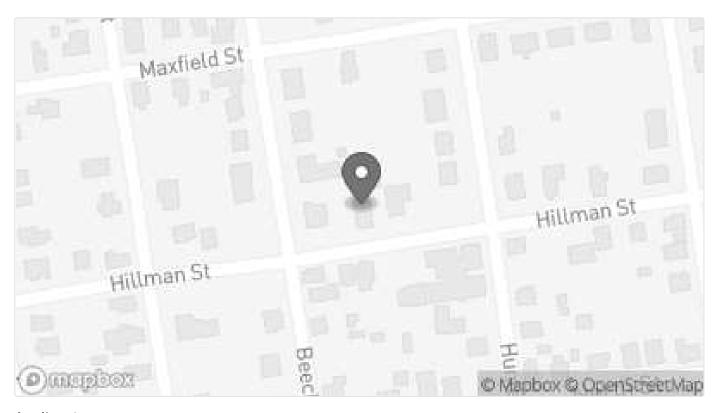




TOTAL TAX				
FISCAL YEAR	TOTAL VALUATION	TOTAL TAXES		
2024	\$343,800	\$4,125.60		
2023	\$274,800	\$3,926.89		
2022	\$227,700	\$3,538.46		

Building Permit

88364



Applicant

Location

417 HILLMAN ST

New Bedford, MA 02740

View location details (/locations/111539)

Created

Feb 22, 2022

Status

Active

Expires

Feb 23, 2023


Details Files (0)

IMPORTANT

Permit Info Applicant Type * **Work Description *** strip roof and reshingle Who is doing the work? * Owner-Occupied? * Occupancy Type * Residential # of Units * Permit For * Roofs - Strip/Re-Shingle **Project Cost *** 18,100 **Building Type** Two Family **Occupant Load** Water Type * Private Well Sewage Disposal System * On Site Disposal **Tenant Name**

3/06/2024, 12.14	Necord 80304 - ViewFornt Cloud
Tenant Phone	
Building Use	
. .	
Construction Type	
Certification	
Applicant Signature *	
	
Documents	
Permit/License Document	
Issued Dec 2, 2022	
City of New Bedford, MA	
Your Profile	
Sign Up (/sign-up)	
Your Records (/dashboard/records)	
Resources	
Search for Records (/search)	
Claim a Record (/claimRecord)	
Employee Login (https://newbedfordma.wo	kflow.opengov.com)

Portal powered by **OpenGov**



Water and Sewer Invoice

Keep this copy for your records

Office Hours Monday - Friday 7:30 am - 3:30 pm

Customer Name	Service Address
DUBREUIL ERIN	417 HILLMAN ST

Bill Number	Bill Date		A	Account Number - Customer Number				Due Date	
3452317	07/15/2024			1009481 - 404449				08/13/2024	
Charge Description		Meter Number	Previous Read Date	Current Read Date	Previous Reading	Current Reading	Read Code	Usage (100 cu. ft.)	Charge Amount
WATER BASE RATE									\$9.92
NB RES WATER USE		47872413	06/03/2024	07/02/2024	3282	3291	Α	9	\$38.97
SEWER BASE RATE									\$9.58
SEWER RESIDENTIAL USAGE									\$63.81
METER RENTAL									\$2.00

READ CODE

A = Actual

E = Estimate

F = Final

100 cu. ft. equals 748 gallons

MAKE CHECKS PAYABLE TO: CITY OF NEW BEDFORD

PO BOX 844551, BOSTON, MA 02284-4551

GO TO WWW.NEWBEDFORD-MA.GOV AND CLICK ON "PAY ONLINE" TO REGISTER FOR ELECTRONIC PAYMENTS

2023 NB CCR @ WWW.NEWBEDFORD-MA.GOV/WATER-QUALITY-REPORT NEW RATES WILL BE EFFECTIVE 7/1/24. IF "E" IS ON BILL CALL 508-979-1550 FOR REPAIR APPT. TO PAY BY PHONE CALL 855-295-9709. INCLUDE BILL # FOR ONLINE PAYMENTS.

Previous Balance \$278.16 \$0.00 \$13.35 Payments Received \$291.51 \$124.28

> **Bill Number** 3452317 Account # - Customer # 1009481 - 404449

\$124.28

Detach and return the portion below with your payment



Department of Public Infrastructure 1105 Shawmut Ave. New Bedford, MA 02746 508-979-1550 Ext 67302



Water and Sewer Invoice **REMIT PORTION**

ALL CHARGES SUBJECT TO SHUT OFF AFTER 45 DAYS WITHOUT ADDITIONAL NOTICE To ensure accurate payment processing, please include your bill number on your check.

Current Charges

Late Fees

Total Due

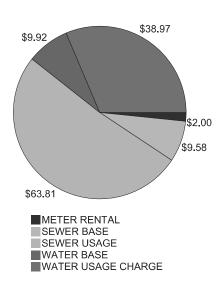
Adjustments

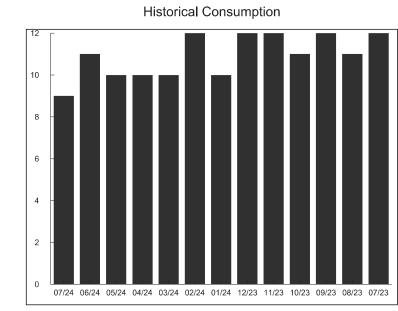
Service Address	Bill Number	Account Number - Customer Number	Due Date	Amount Due
417 HILLMAN ST	3452317	1009481 - 404449	08/13/2024	\$124.28

DUBREUIL ERIN 417 HILLMAN ST NEW BEDFORD, MA 02740-2612 City of New Bedford PO BOX 844551 Boston MA 02284-4551

20146042025503452317500000124289

Current Bill Breakdown





If your bills are currently being estimated (see Read Code on front of invoice) please call the Department of Public Infrastructure at 508-979-1550 ext. 67302 immediately to schedule an appointment to address this.

The property owner must keep the meter within their premises easily accessible for reading at all times. The owner will be held responsible for proper protection of the meter from all damage which may occur due to freezing or from hot water backing from over-heated house boiler or other causes.

The owner of the property shall pay, at the established meter rate, for amount of water registered, whether used or wasted.

Should a meter fail to register, for any cause, the quantity shall be determined and the charge made, based on average amount registered by the meter when in order.

No meter shall be disconnected from the pipe, moved or disturbed without permission from the Water Registrar, who will send a properly authorized person to attend to any change needed.

If not paid within 30 days from date of the bill, 10% (\$2.00 minimum) will be added to the water portion and sewer portion of the bill.

The property owner is responsible for a service charge of \$50.00 when the water supply is turned off and \$50.00 when the water supply is turned on.

56550

CHANGE OF ADDRESS NOTIFICATION

Account No.:		(Require	ed)
Name:			
Address:			
City, State, Zip:			
E-Mail Address:			
Required Signature:	Telephone: ()	

Send Change of Address Forms to: Department of Public Infrastructure

1105 Shawmut Ave New Bedford, MA 02746