

Prop	erty Information	y Information	
File#:	BS-X01693-9995621668	Requested Date: 07/17/2024	Update Requested:
Owner:	MENSER PAUL	Branch:	Requested By:
Address 1:	5 HOWLAND CIR	Date Completed:	Update Completed:
Address 2:		# of Jurisdiction(s):	
City, State Zip	: TRENTON, NJ	# of Parcel(s):	

Notes

CODE VIOLATIONS Per Town of Hamilton Department of Zoning there are no Code Violation cases on this property.

Collector: Town of Hamilton

Payable Address: 2090 Greenwood Ave Room 210 Hamilton Township, NJ 08609

Business# 609-890-3622

PERMITS Per Town of Hamilton Building Department there are no Open/Pending/ Expired Permit on this property.

Collector: Town of Hamilton

Payable Address: 2090 Greenwood Ave Room 210 Hamilton Township, NJ 08609

Business# 609-890-3622

SPECIAL ASSESSMENTS Per Town of Hamilton Department of Finance there are no Special Assessments/liens on the property.

Collector: Town of Hamilton

Payable Address: 2090 Greenwood Ave Room 210 Hamilton Township, NJ 08609

Business# 609-890-3622

DEMOLITION NO



UTILITIES Water

Account #: N/A Payment Status: N/A Status: Pvt & Lienable Amount: N/A

Good Thru: N/A Account Active: Yes Collector: Aqua New Jersey

Payable Address: 10 Black Forest Rd, Hamilton Township, NJ 08691

Business # 877-987-2782

UNABLE TO PROVIDE INFORMATION TO THIRD PARTIES. HOMEOWNERS AUTHORIZATION

REQUIRED.

Sewer

Account #: 12117-0 Payment Status: DUE Status: Pvt & Non-Lienable Amount: \$195.00 Good Thru: 10/01/2024

Account Active: Yes Collector: Hamilton Township

Payable: 2090 Greenwood Ave. Hamilton, NJ 08609

Business # (609) 586-0311

Garbage:

Garbage bills are included in the real estate property taxes.

16/08/2024, 11:37 WIPP

Block/Lot/Qual:	1955. 20.
Property Location:	5 HOWLAND CIR
Service Location:	5 HOWLAND CIR
Owner Name/Address:	MENSER PAUL
	5 HOWLAND CIRCLE

16/08/2024, 11:50 SDL Portal

## Hamilton Township | 5 HOWLAND CIR 1955 20 - Other

Last Updated: 5/2/2022 8:34 AM

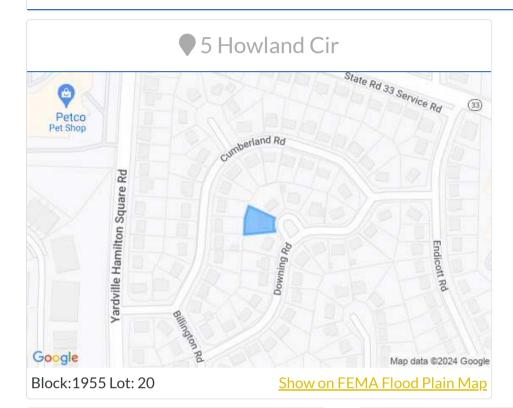


Block: 1955 Lot: 20

Other

**Section Summary** 







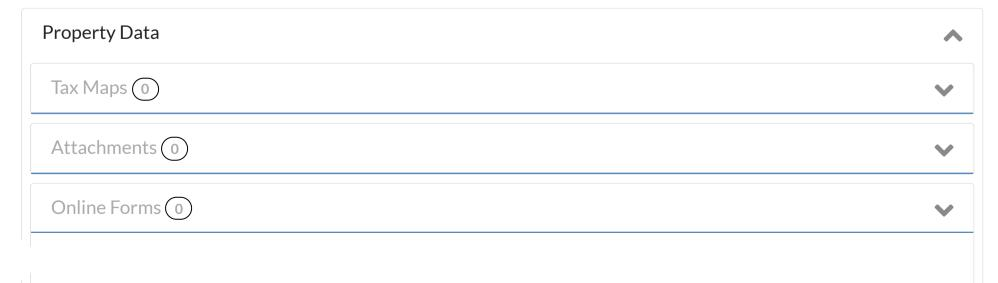
	<b>A</b> Location
Street	5 Howland Cir
City	HAMILTON TOWNSHIP
Zip	08690
Block	1955
Lot	20
Qualifier	

<b>i≡</b> De	tails
Building	1SF G1
Land	50X116
Acreage	0.133 acres <sup>2</sup>
Property Class	- Other
Last Sale Price	\$235000
Last Sale Date	4/29/2013

<b>■</b> GeoAreas	
Ward	
Zoning	
DPW District	
Historic	
Census	

	Owner
Name	*******
Address	5 Howland Circle
City, State	Hamilton, NJ
Zip Code	08690

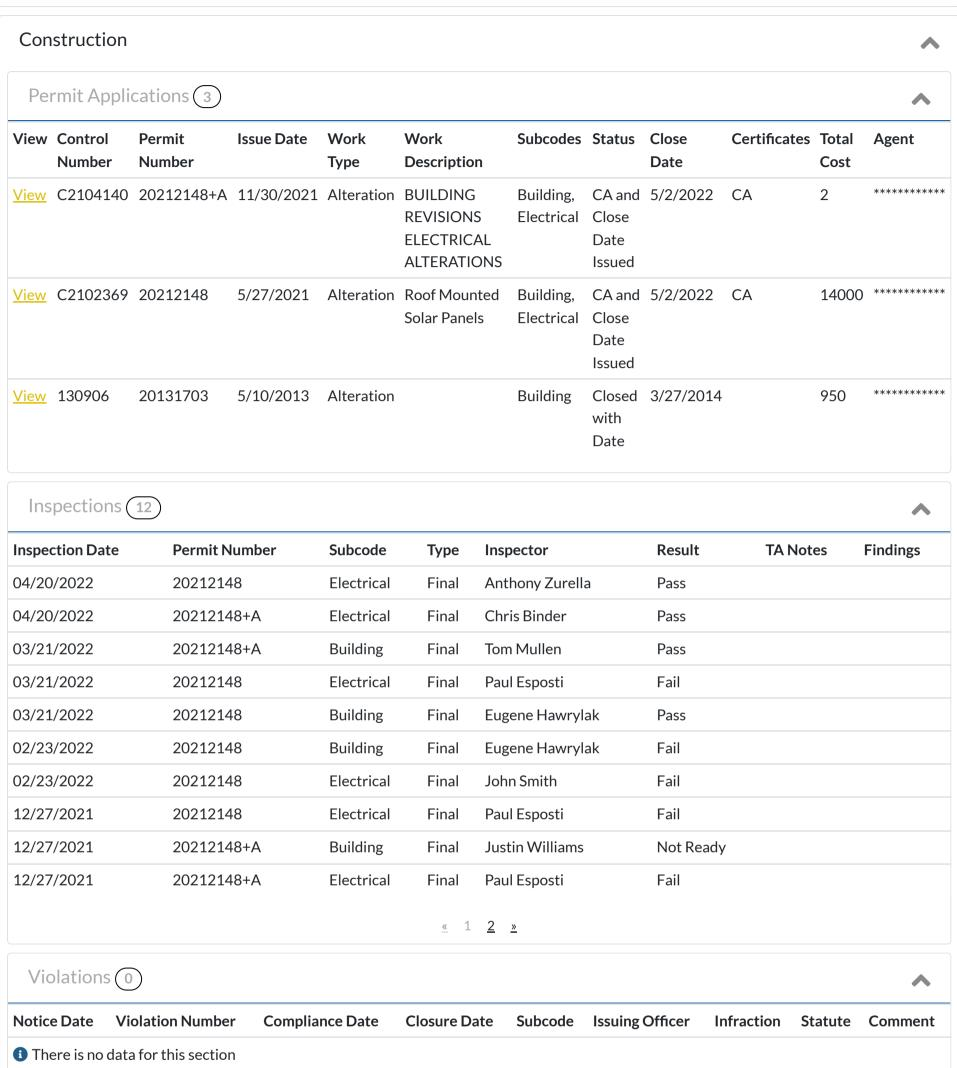
■ Assessed Va	luation
Land	\$84500
Improvements	\$146800
Total	\$231300



16/08/2024, 11:50 SDL Portal

Name Module Public ID Created Status Location

1 There are no available form submissions for this property



① Every effort has been made to offer the most current and correct information possible. Original records may differ from the information on these pages. Verification of information on source documents is recommended.

16/08/2024, 11:39 WIPP



Utility Account:	12117-0			
Block/Lot/Qual:	1955. 20.			
Property Location:	5 HOWLAND CIR			
Service Location:	5 HOWLAND CIR			
Owner Name/Address:	MENSER PAUL			
	5 HOWLAND CIRCLE			
	HAMILTON NJ 08690			

## Sewer

Make a P	Payment	Project Interest	Last Payment: 04	/10/24		
Current Cl	harges:					
Service	<b>Due Date</b>	Billed	Balance	Interest	<b>Total Due</b>	Status
Sewer	10/01/2024	195.00	195.00	0.00	195.00	OPEN
Total		195.00	195.00	0.00	195.00	
Prior Paid	Charges:					
Service	<b>Due Date</b>	Billed	Balance	Interest	<b>Total Due</b>	Status
Sewer	03/01/2024	195.00	0.00	0.00	0.00	PAID
Sewer	10/01/2023	195.00	0.00	0.00	0.00	PAID
Sewer	03/01/2023	195.00	0.00	0.00	0.00	PAID
Total		585.00	0.00	0.00	0.00	

**Return to Home**