

Property Information		Request Information	<b>Update Information</b>		
File#:	BS-X01693-2199691680	Requested Date: 07/17/2024	Update Requested:		
Owner:	PAPA, VINCENT C	Branch:	Requested By:		
Address 1:	49 MOUNTAIN VIEW AVENUE	Date Completed:	Update Completed:		
Address 2:		# of Jurisdiction(s):			
City, State Zip: LONG VALLEY, NJ		# of Parcel(s):			

### **Notes**

CODE VIOLATIONS Per Town of Washington Department of Zoning there are no Code Violation cases on this property.

Collector: Town of Washington

Payable Address: 43 Schooley's Mountain Road Long Valley, NJ 07853

Business# 908-876-4711 x1238

PERMITS Per Town of Washington Building Department there are Open Permits on this property.

Permit# 23-577

Permit Type: Mechanical

Permit# 23-576

Permit Type: REPLACEMENT WATER HEATER

Collector: Town of Washington

Payable Address: 43 Schooley's Mountain Road Long Valley, NJ 07853

Business# 908-876-4711 x1238

SPECIAL ASSESSMENTS Per Town of Washington Department of Finance there are no Special Assessments/liens on the property.

Collector: Town of Washington

Payable Address: 43 Schooley's Mountain Road Long Valley, NJ 07853

Business# 908-876-4711 x1238

DEMOLITION NO

UTILITIES Water & Sewer:

Account #: 394-0 Payment Status: DUE Status: Pvt & Non-Lienable

Amount: \$475.79 Good Thru: 07/31/2024 Account Active: Yes Collector: WTMUA

Payable: 46 East Mill Road Long Valley, NJ 07853

Business # 908-876-3145

Garbage:

Garbage private hauler with lien status and balance unknown.

## **Search Tax Records**

		Owner I	Informatior	l		
Tax Year District Block Qualification Code	2024 Washingt 00035.	con Township		District Code Lot		38 00041.
Owner's Name Owner's Street Owner's City, State Owner's Zip Code Deduction Amount Senior Citizens Widows Disabled Persons		TAIN VIEW AVE		Bank Code Number of Ov Veterans Surviving Spo		00597 0000 0000 0000
		Property	Informatio	n		
Property Location Land Description Property Class Code Building Description Deed Book Number Deed Book Page		49 MOUNTAIN \ 1.460 AC 2 2SF-R-1BG 06101 00107	/IEW AVE Acreage Zoning Tax Map F	age	1.46 R-1 35	
Deed Dook Fage Deed Date Year Constructed Additional Lots 1 Additional Lots 2		06/25/04 1965	Sales Pric Building S	e quare Feet	\$379,50 2240	0.00
Prior Block Prior Qualification		00035.	Prior Lot		00015.	
Exempt Property Lis Exempt Statute Nun Exempt Facility Nam	nber	Exempt Prop 0000000	erty Inform	nation		
Initial Filing Date Further Filing Date	e 	06/23/87 10/23/18				
		Asse	ssments			
Land Value Improvement Value		\$176,900.00 \$166,500.00				
Net Taxable Value Prior Year Taxes Current Year Taxes		\$343,400.00 \$9,738.82 \$9,986.07				
		Sales I	nformation			
		Juics 1				
Serial Number Price	ce Dee	d Date Book Page	SR1A Detail			

The maps and data available for access at this website is provided "as-is" without warranty or any representation of accuracy, timeliness or completeness. The burden for determining accuracy, completeness, timeliness, merchantability and fitness for or the appropriateness for use rests solely on the user accessing this information.

Subject: RE: OPRA 49 MOUNTAIN VIEW AVENUE // CODE/PERMIT/SPECIAL ASSESSMENT REQUEST

Some people who received this message don't often get email from <a href="mailto:hhazen@wtmorris.net">hhazen@wtmorris.net</a>. <a href="mailto:Learn why this is important">Learn why this is important</a>

**CAUTION:** This email originated from outside of the organization. Do not click links or open attachments unless you recognize the sender and know the content is safe.

#### Good Morning,

Attached find the permit history for the above address. There are no building dept violations on the property.

#### Thank you!



Haleigh Hazen **Technical Assistant**43 Schooley's Mountain Road
Long Valley, NJ 07853
Phone: 908-876-4711 x1238

Fax: 908-876-5082

26/07/2024, 16:19 SDL Portal

# Washington Township | 49 MOUNTAIN VIEW AVE 35 41 - Other


Last Updated: 3/28/2024 9:22 AM

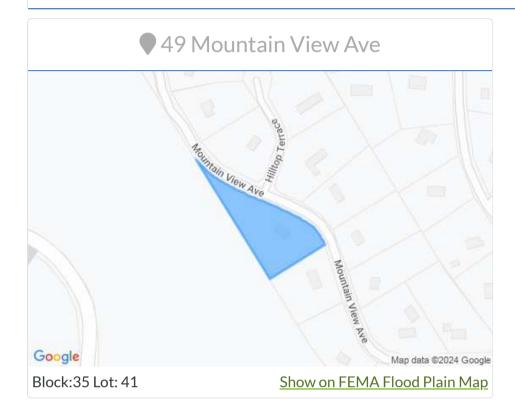


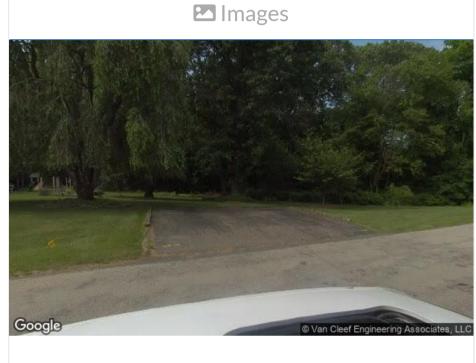
Block: 35 Lot: 41

Other

**Section Summary** 







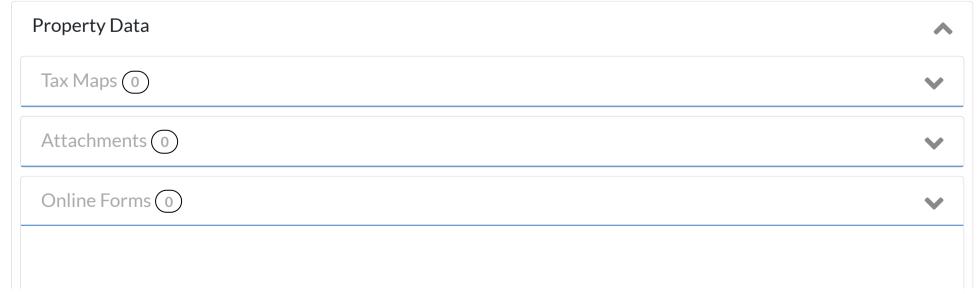
Street 49 Mountain View Ave  City  Zip  Block 35  Lot 41		<b>A</b> Location
Zip Block 35 Lot 41	Street	49 Mountain View Ave
Block 35 Lot 41	City	
Lot 41	Zip	
	Block	35
Our life and	Lot	41
Quaiiner	Qualifier	



<b>∭</b> GeoAre	eas
Ward	
Zoning	
DPW District	
Historic	
Census	

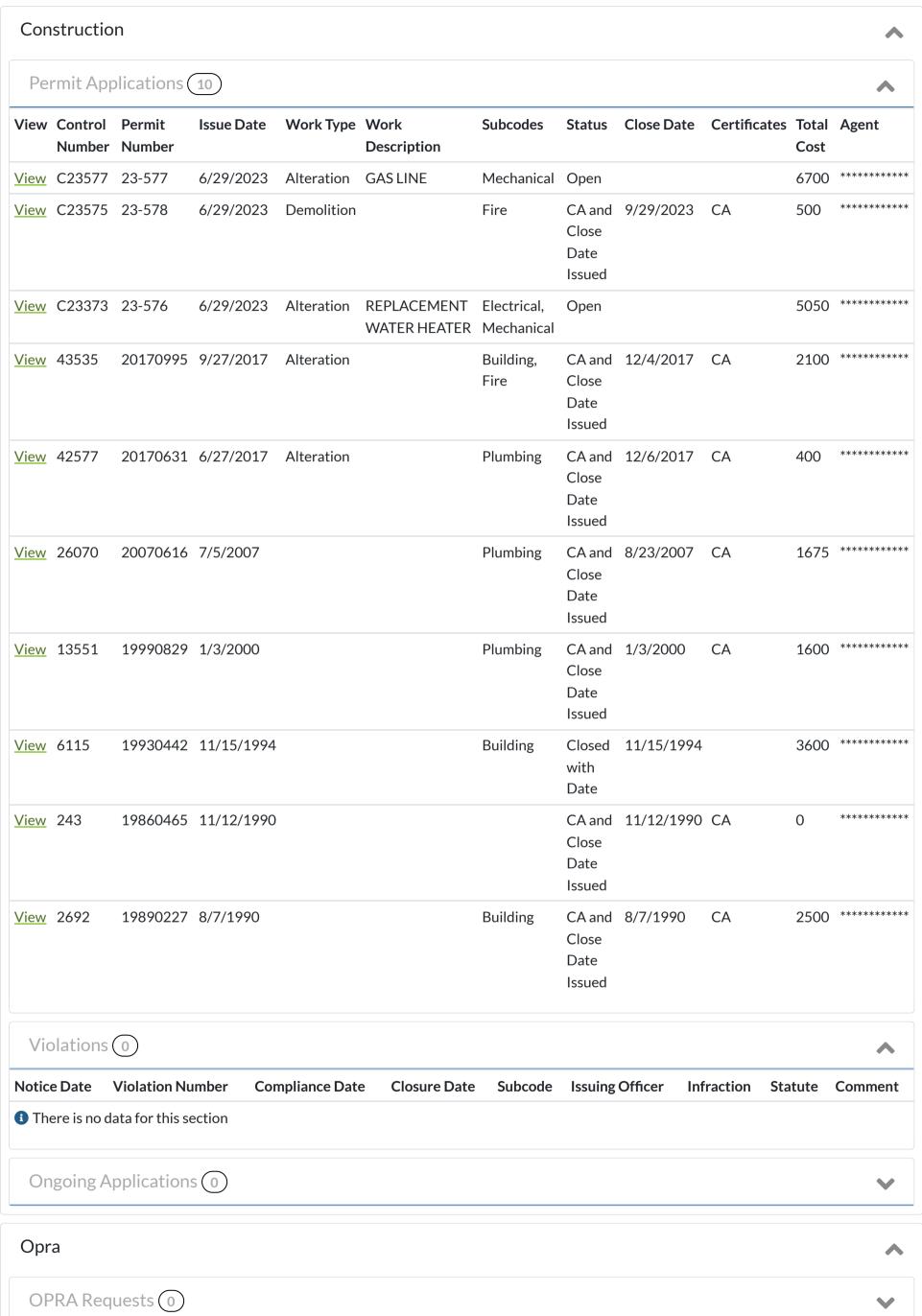
Owner					
Name	*******				
Address	49 Mountain View Ave				
City, State	Long Valley , NJ				
Zip Code	07853				

■ Assessed Va	luation
Land	\$176900
Improvements	\$166500
Total	\$343400

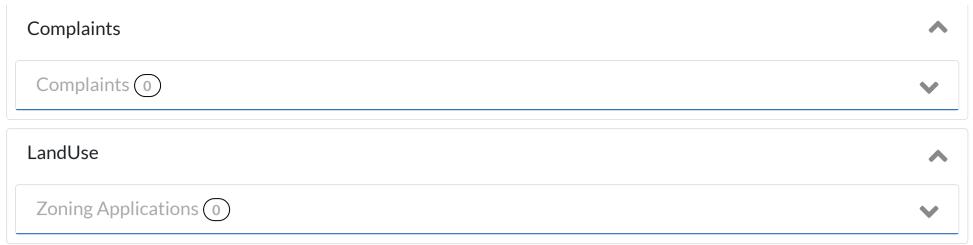


26/07/2024, 16:19

SDL Portal Module **Public ID** Name Created **Status** Location 1 There are no available form submissions for this property Construction Permit Applications (10)



26/07/2024, 16:19 SDL Portal



• Every effort has been made to offer the most current and correct information possible. Original records may differ from the information on these pages. Verification of information on source documents is recommended.



## 1. Permits

Permit Number	Permit Issue Date	Location Address	Block	<u>Lot</u>	Application Date	Application Status	Work Description Com
23-576	06/29/2023	49 MOUNTAIN VIEW AVE	35	41	04/10/2023	Open	
23-578	06/29/2023	49 MOUNTAIN VIEW AVE	35	41	05/31/2023	CA and Close Date Issued	TANK REMOVAL
23-577	06/29/2023	49 MOUNTAIN VIEW AVE	35	41	05/31/2023	Open	OIL TO GAS CONVERSION REPLACE OIL BURNER GUN
20170995	09/27/2017	49 MOUNTAIN VIEW AVE	35	41	09/26/2017	CA and Close Date Issued	CHIMNEY LINER
20170631	06/27/2017	49 MOUNTAIN VIEW AVE	35	41	03/31/2017	CA and Close Date Issued	TANK INSTALL (AST) GASLINE
20070616	07/05/2007	49 MOUNTAIN VIEW AVE	35	41	07/05/2007	CA and Close Date Issued	Tank Demo & Install
19930442	11/15/1994	49 MOUNTAIN AVE	35	41	11/15/1994	Closed with Date	CHIMNEY
<b>Grand Totals</b>							

Date Printed: 7/22/2024

29/07/2024, 09:40 WIPP



Utility Account:	394-0
Block/Lot/Qual:	35. 41.
Property Location:	49 MOUNTAIN VIEW AVE
Service Location:	
Owner Name/Address:	PAPA, VINCENT
	49 MOUNTAIN VIEW AVE
	LONG VALLEY, NJ 07853-3124

Water/Sewer

Current Ch	narges:								
Service	<b>Due Date</b>	Billed	Balance	Interest	<b>Total Due</b>	Status	Reading	Read Date	Usage
Water	07/31/2024	146.00	146.00	0.00	146.00	OPEN	260760	06/17/2024	14840
Sewer	07/31/2024	329.79	329.79	0.00	329.79	OPEN			
Total		475.79	475.79	0.00	475.79	_			
Prior Paid	Charges:								
Service	<b>Due Date</b>	Billed	Balance	Interest	<b>Total Due</b>	Status	Reading	<b>Read Date</b>	Usage
Water	04/30/2024	141.35	0.00	0.00	0.00	PAID	245920	03/15/2024	13720
Sewer	04/30/2024	329.79	0.00	0.00	0.00	PAID			
Water	01/31/2024	145.44	0.00	0.00	0.00	PAID	232200	12/21/2023	15280
Sewer	01/31/2024	329.79	0.00	0.00	0.00	PAID			
Water	10/31/2023	168.30	0.00	0.00	0.00	PAID	216920	09/19/2023	18880
Sewer	10/31/2023	324.92	0.00	0.00	0.00	PAID			
Total		1,439.59	0.00	0.00	0.00				

**Return to Home**