

Property Information		Request Information		<b>Update Information</b>	
File#:	BS-X01693-9027484773	Requested Date:	07/17/2024	Update Requested:	
Owner:	CHADALAWADA,SOUJANYA & CHADALVADA,D	Branch:		Requested By:	
Address 1:	62 Walnut St	Date Completed:		Update Completed:	
Address 2:		# of Jurisdiction(s):			
City, State Zip	: EDISON, NJ	# of Parcel(s):	1		

#### **Notes**

CODE VIOLATIONS Per Township of Edison Department of Zoning there are no Code Violation cases on this property.

Collector: Township of Edison

Payable: 100 Municipal Boulevard, Edison, NJ 08817

Business# 732-248-7350

PERMITS Per Township of Edison Building Department there are no Open/Pending/ Expired Permit on this property.

Collector: Township of Edison

Payable: 100 Municipal Boulevard, Edison, NJ 08817

Business# 732-248-7350

SPECIAL ASSESSMENTS Per Township of Edison Tax Collector Department there are no Special Assessments/liens on the property.

Collector: Township of Edison

Payable: 100 Municipal Boulevard, Edison, NJ 08817

Business# 732-248-7350

DEMOLITION NO

UTILITIES WATER

Account #: 9019897-0 Payment Status: PAID Status: Pvt & Lienable Amount: \$0.00 Good Thru: N/A Account Active: Active Collector: Edison Township

Payable Address: 100 Municipal Boulevard, Edison, NJ 08817

Business # 732-248-7228

**SEWER** 

Account #: 19897-0 Payment Status: DUE Status: Pvt & Lienable Amount: \$132.29 Due Date: 10/01/2024 Account Active: Active Collector: Edison Township

Payable Address: 100 Municipal Boulevard, Edison, NJ 08817

Business # 732-248-7228

GARBAGE

Garbage bills are included in the Real Estate Property taxes.

## Edison Township | 62 WALNUT ST

822 33 - Residential

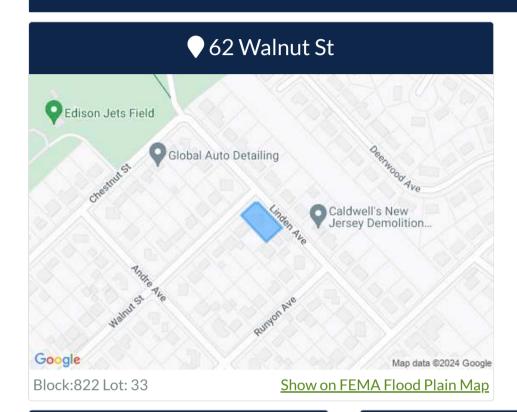
Last Updated: 7/17/2023 6:42 PM


# 62 Walnut St

Block: 822 Lot: 33 Residential

## **Section Summary**







<b>A</b> Location					
Street	62 Walnut St				
City					
Zip					
Block	822				
Lot	33				
Qualifier					

<b>፤</b> ⊒ Details					
1SF					
75X130					
acres²					
2 - Residential					
\$10					
1/1/2019					

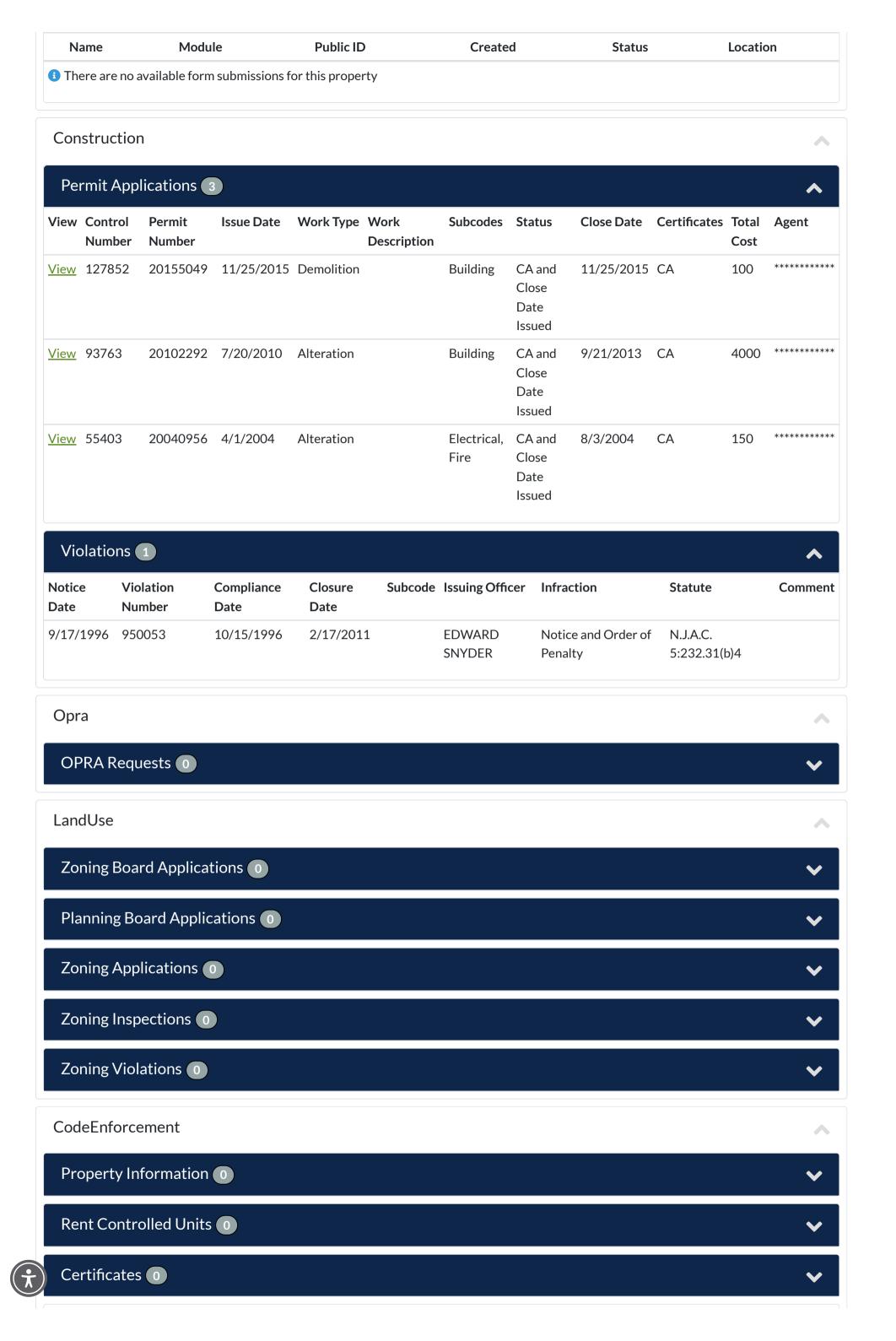
<b>■</b> GeoAreas				
Ward				
Zoning				
DPW District				
Historic				
Census				


<b>_</b> Owner				
Name	********			
Address	1281 Briggs Way			
City, State	Garnet Valley , PA			
Zip Code	19060			

Assessed Valuation				
Land	\$83600			
Improvements	\$40100			
Total	\$123700			









1 Every effort has been made to offer the most current and correct information possible. Original records may differ from the information on these pages. Verification of information on source documents is recommended.





Utility Account:	9019897-0
Othicy Account.	9019037-0
Block/Lot/Qual:	822. 33.
Property Location:	62 WALNUT ST
Service Location:	
Owner Name/Address:	CHADALAWADA,SOUJANYA & CHADALVADA,D
	1281 BRIGGS WAY
	GARNET VALLEY, PA 19060

### Water

View Current Bill Project Interest Last Payment: 07/26/24

#### **Current Charges:**

Service	Due Date	Billed	Balance	Interest	<b>Total Due</b>	Status
Water	07/15/2024	126.11	0.00	0.00	0.00	PAID
Total		126.11	0.00	0.00	0.00	

#### **Prior Paid Charges:**

Service	Due Date	Billed	Balance	Interest	<b>Total Due</b>	Status
Water	04/15/2024	126.11	0.00	0.00	0.00	PAID
Water	01/15/2024	93.83	0.00	0.00	0.00	PAID
Water	10/15/2023	93.83	0.00	0.00	0.00	PAID
Total		313.77	0.00	0.00	0.00	

**Return to Home** 





Utility Account: 19897-0

Block/Lot/Qual: 822. 33.

Property Location: 62 WALNUT ST

Service Location: CHADALAWADA, SOUJANYA & CHADALVADA, D

1281 BRIGGS WAY

GARNET VALLEY, PA 19060

Sewer

View Current Bill Project Interest Last Payment: 08/20/24

**Current Charges:** 

Service	Due Date	Billed	Balance	Interest	<b>Total Due</b>	Status
Sewer	10/01/2024	132.75	132.29	0.00	132.29	OPEN
Total		132.75	132.29	0.00	132.29	

#### **Prior Paid Charges:**

Service	Due Date	Billed	Balance	Interest	<b>Total Due</b>	Status
Sewer	07/10/2024	132.75	0.00	0.00	0.00	PAID
Sewer	10/01/2023	199.89	0.00	0.00	0.00	PAID
Sewer	06/01/2023	199.89	0.00	0.00	0.00	PAID
Total		532.53	0.00	0.00	0.00	

**Return to Home**