

Property Information		Request Information		Update Information
File#:	BF-X01719-5729367289	Requested Date:	07/29/2024	Update Requested:
Owner:	David Pack	Branch:		Requested By:
Address 1:	15610 SW 89 AVE	Date Completed:	09/13/2024	Update Completed:
Address 2:		# of Jurisdiction(s):		
City, State Zip	: MIAMI, FL	# of Parcel(s):	1	

Notes

CODE VIOLATIONS Per Miami-Dade County Department of Zoning there are no Code Violation cases on this property.

Collector: Miami-Dade County

Payable: 11805 SW 26th Street Miami, Florida 33175

Business # 786-315-2000

Per Village of Palmetto Bay Department of Zoning there are no Code Violation cases on this property.

Collector: Village of Palmetto Bay

Payable: 9705 East Hibiscus Street Palmetto Bay, FL 33157

Business # 305-259-1250

UNABLE TO PROVIDE DOCUMENTATION TO THIRD PARTIES. VERBAL INFO ACQUIRED.

PERMITS Per Miami-Dade County Building Department there are no Open/Pending/ Expired Permit on this property.

Collector: Miami-Dade County

Payable: 11805 SW 26th Street Miami, Florida 33175

Business # 786-315-2000

Per Village of Palmetto Bay Building Department there are no Open/Pending/ Expired Permit on this property.

Collector: Village of Palmetto Bay

Payable: 9705 East Hibiscus Street Palmetto Bay, FL 33157

Business # 305-259-1250

SPECIAL ASSESSMENTS Per Miami-Dade County Department of Finance there are no Special Assessments/liens on the property.

Collector: Miami-Dade County

Payable: 200 NW 2nd Avenue 1st Floor Miami FL 33128

Business # 305-270-4916

Per Village of Palmetto Bay Department of Finance there are no Special Assessments/liens on the property.

Collector: Village of Palmetto Bay

Payable: 9705 East Hibiscus Street Palmetto Bay, FL 33157

Business # 305-259-1250

UNABLE TO PROVIDE DOCUMENTATION TO THIRD PARTIES. VERBAL INFO ACQUIRED.

DEMOLITION NO



UTILITIES Water, Sewer & Storm Water

Account #: N/A Payment Status: N/A Status: Pvt & Lienable

Amount: N/A Good Thru: N/A Account Active: N/A

Collector: Miami Dade Public Works

Payable: 111 NW 1st Street, Miami, FL 33128

Business # 305-665-7477 x1,1,9

UNABLE TO PROVIDE INFORMATION TO THIRD PARTIES. HOMEOWNERS AUTHORIZATION

REQUIRED.

GARBAGE

Account #: 11841668 Payment Status: Paid Status: Pvt & Lienable. Amount Due: \$0.00 Good Thru: NA Account Active: YES

Collector: Miami Dade Solid Waste Management

Payable Address: 2525 Northwest 62nd Street 5th Floor Miami, Florida 33147

Business # (305) 665-7477

e-Permitting





mlamidade.gov

Permit History Inquiry

	1,,,,,,,,,	I			
Permit Number:	1993223583	Issue Date:	05/26/1993		
Process Number:	B1993278895	CO/CC Release Date:			
Permit Type:	ELEC	Master Permit Number:	0		
Building Code:	SFBC	Bldg CO Release Date:			
Categories:	BURGLAR ALARM				
Address:	15610 SW 89 AVE	'			
Owner's Name: RICHARD REDMOND &W ANNE L					
Folio Number:	33-5028-001-0010				
Proposed Use:	SINGLE FAM RES-CLUS	SINGLE FAM RES-CLUST-ZERO LOT-TOWN			
Contractor:	000018956	IDEAL ENGINEER & EC	UIPMENT CORP		
Tradesman:	LIMONTA JORGE M				
Permit expired (Y/N):		Expiration Date:			
New Issue Date:		Revision Date:			
Extension Date:		Last Inspection Date:	08/11/1993		
Inspection Type:	FINAL	Inspection Disposition:	REJECTED NOT T		
Request Date:	08/10/1993	Inspection Date:	08/11/1993		
Last Approved Inspection Date:					
Inspection Comments:	C PERM				

PERMIT REVOKE/CANCEL "OUT OF JURISDICTION SEE PALMETTO BAY. SR #33521 "

BLDG Home Page | BLDG Main Menu | BLDG Permit Menu | BLDG Plans Processing Menu | Inspection Types | Address Format

Home | About | Phone Directory | Privacy | Disclaimer

E-mail your comments, questions and suggestions to Webmaster
This page was last edited on: February 23, 2004

Web Site © 2004 Miami-Dade County. All rights reserved.

https://wwwx.miamidade.gov/Apps/RER/ePermittingMenu/Home/PermitHistoryInquiry?PERM=1993223583

CODE ENFORCEMENT ONLINE SYSTEM

NO CITATIONS FOUND FOR ADDRESS					
Citation	Folio	Name	Mailing Address		
Mailing Ad	dress of \	/iolator/Par	ty 🛭		
15610 SV	V 89TH				
All	Citations				
О	en Citatio	ns Only			
Search	Re	eset			

Please be advised:

The Clerk of the Court and Comptroller of Miami-Dade County makes every effort to ensure the accuracy of the following information; however it makes no warranties or representations whatsoever regarding the completeness, accuracy, or timeliness of such information and data. Information on this website has been posted with the intent that it be readily available for personal and public non-commercial (educational) use and to provide the public with direct online access to information in the Clerk and Comptroller's Office information systems. Other than making limited copies of this website's content, you may not reproduce, retransmit, redistribute, upload or post any part of this website, including the contents thereof, in any form or by any means, or store it in any information storage and retrieval system, without prior written permission from the Clerk and Comptroller's Office. This website does not provide legal advice of any kind. If you require legal advice, please consult a qualified attorney of your choosing.

Service through the Clerk and Comptroller's electronic access is not the official record of the Clerk and Comptroller. In order to assure the accuracy of the data or information, the Clerk and Comptroller's office should be consulted regarding the Official Court Record.

If you are interested in obtaining permission to reproduce, retransmit or store any part of this website beyond that which you may use for personal use, as defined above, visit our <u>Web API Services</u> (https://www2.miamidadeclerk.gov/Developers). You can review the complete https://www8.miamidade.gov/global/disclaimer/disclaimer.page).

General

Neighborhood & Building Code Violations

Search an Address/Folio/Case#/CSR# to find all Open, Lien, Civil, and Referred to Finance Neighborhood cases and Building cases associated with that property; as well as cases closed for the past five years.

•

15610 SW 89TH

X



No results found



-80.245 25.807 Degr

Click on the for help on the use of this viewer.

More GIS

Neighborhood & Building Code Violations

Search an Address/Folio/Case#/CSR# to find all Open, Lien, Civil, and Referred to Finance Neighborhood cases and Building cases associated with that property; as well as cases closed for the past five years.

-

3350280010010

X



No results found



visibility where you left off.

-80.339 25.625 Degr

Click on the for help on the use of this viewer.

13/09/2024, 09:46 Search Results



Home

Citizen Services

Employee Services

Business Services

▲Permits & Inspections: Search Results

Logon Help Contact

M New Permit Search

Permit Search Results

Permit#:	App. Date	Street Address	Туре	Description	Fees Due
BLD-2022-8479	04/13/2022	15610 SW 89 AVE	WINDOWS/DOORS (RESIDENTIAL/COMM)	REPLACEMENT OF (12)WINDOWS & (5)DOORS F.B.C. 7th Edition (2020)	0.00
BRF-2012-0475	04/09/2012	15610 SW 89 AVE	SHINGLE ROOF	RE-ROOF TILE TO SHINGLE 2700 SF	0.00
ZLG-2006-0395	03/29/2006	15610 SW 89 AVE	LEGACY CONVERSION	NEW OUTBUILDING / SWIMMING POOL , DECK & SPA /	0.00
ZLG-2006-2676	05/05/2006	15610 SW 89 AVE	LEGACY CONVERSION	NEW OUTBUILDING / ELECTRICAL FOR POOL & SPA /	0.00
ZLG-2006-3297	04/27/2006	15610 SW 89 AVE	LEGACY CONVERSION	CHANGE OUT / EXACT A/C CHANGEOUT 3.5 TONS , 10 KW /	0.00
ZLG-2006-3686	03/29/2006	15610 SW 89 AVE	LEGACY CONVERSION	NEW OUTBUILDING / POO PIPING /	0.00
ZLG-2006-3745	05/04/2006	15610 SW 89 AVE	LEGACY CONVERSION	REPAIR/REMODEL SF RESIDENTIAL / NEW WATER SERVICE /EMERGENCY WATER SERVICE REPAIR	0.00

Search Result(s)

Sorry, did not find any case based on your search entry or entries.

Please try a new search.

Please take note of the following.

For the **Address** tab, the three options **Property Address**, **House Number** and **Street or Avenue** can only be used one at a time.

If using **House Number**, it should be numeric only.

If using **Street or Avenue**, Directions should not be included. It should start with a number followed by abbreviated street or avenue. Example: 87 AVE

If using **Property Address** it should be in the format: House Number - Direction or Street Name - Street Type Example: 12345 NW 6 TER

For **Property Address** or **Street or Avenue** entry, only the following abbreviations are accepted:

- AVE
- BLVD
- CIR
- CT
- HWY
- LN
- PL
- PSGE
- ST
- TER

If Property Address entry has directions, directions must be abbreviated as shown below:

- [
- N
- NE
- NW
- S
- SE
- SW
- W

Search Cases

The **Regulation Cases** application allows for searching of building code enforcement cases in unincorporated Miami-Dade or the regulatory jurisdiction of Miami-Dade County, including:

- work without a permit
- · expired permits which lack mandatory inspections
- · unsafe structures
- · other building code-related violations

Enforcement cases are created based on complaints received from the public, proactive investigations prompted by Miami-Dade County inspectors during performance of their daily duties, or reported by other agencies.

Search cases below. For a list of all active enforcement cases by date, please click on the **Reports** in the menu.

Case Number	Address	Folio Number	licket Number	Permit Number	Owner Name
Violator Name					
Please use only	one of the op	otions below.			
15610 SW 89TH	4				
Or					
Enter House Nu	ımber				
Or					
Enter Street or A	Avenue				
Submit					

© 2024 Miami-Dade County. All rights reserved.

Miami-Dade Home (https://www.miamidade.gov)

Search Result(s)

Sorry, did not find any case based on your search entry or entries.

Please try a new search.

Please take note of the following.

For the **Address** tab, the three options **Property Address**, **House Number** and **Street or Avenue** can only be used one at a time.

If using **House Number**, it should be numeric only.

If using **Street or Avenue**, Directions should not be included. It should start with a number followed by abbreviated street or avenue. Example: 87 AVE

If using **Property Address** it should be in the format: House Number - Direction or Street Name - Street Type Example: 12345 NW 6 TER

For **Property Address** or **Street or Avenue** entry, only the following abbreviations are accepted:

- AVE
- BLVD
- CIR
- CT
- HWY
- LN
- PL
- PSGE
- ST
- TER

If Property Address entry has directions, directions must be abbreviated as shown below:

- [
- N
- NE
- NW
- S
- SE
- SW
- W

Search Cases

The **Regulation Cases** application allows for searching of building code enforcement cases in unincorporated Miami-Dade or the regulatory jurisdiction of Miami-Dade County, including:

- work without a permit
- · expired permits which lack mandatory inspections
- · unsafe structures
- · other building code-related violations

Enforcement cases are created based on complaints received from the public, proactive investigations prompted by Miami-Dade County inspectors during performance of their daily duties, or reported by other agencies.

Search cases below. For a list of all active enforcement cases by date, please click on the **Reports** in the menu.

Case Number	Address	Folio Number	Ticket Number	Permit Number	Owner Name
Violator Name					
335028001001	0				
Numeric only, no	dashes				
Submit					

© 2024 Miami-Dade County. All rights reserved.

Miami-Dade Home (https://www.miamidade.gov)

e-Permitting





mlamidadegov

Permit History Inquiry

Permit Number:	1993017797	Issue Date:	10/21/1992		
Process Number:	C1993023075	CO/CC Release Date:	10/21/1002		
	1				
Permit Type:	BLDG	Master Permit Number:	0		
Building Code:	SFBC	Bldg CO Release Date:			
Categories:	TILE ROOF				
Address:	15610 SW 89 AVE				
Owner's Name:	RICHARD REDMOND &W ANNE L				
Folio Number:	33-5028-001-0010				
Proposed Use: SINGLE FAM RES-CLUST-ZERO LOT-TOWN					
Contractor:	CCC052470 WILSON ANTHONY BRADFORD				
Tradesman:	WILSON ANTHONY B				
Permit expired (Y/N):		Expiration Date:			
New Issue Date:	06/19/2000	Revision Date:			
Extension Date:		Last Inspection Date:	06/21/2000		
Inspection Type:	BEFORE ANCHOR SHEET IS COVERE	Inspection Disposition:	INSP. & APPROV		
Request Date:	06/20/2000	Inspection Date:	06/21/2000		
Last Approved Inspection Date:					
Inspection Comments:	009 & 010 ALSO 001 BY 045 #21181				

PERMIT REVOKE/CANCEL "OUT OF JURISDICTION SEE PALMETTO BAY. SR #33521 "

BLDG Home Page | BLDG Main Menu | BLDG Permit Menu | BLDG Plans Processing Menu | Inspection Types | Address Format

<u>Home</u> | <u>About</u> | <u>Phone Directory</u> | <u>Privacy</u> | <u>Disclaimer</u>

E-mail your comments, questions and suggestions to Webmaster
This page was last edited on: February 23, 2004

Web Site © 2004 Miami-Dade County. All rights reserved.

https://wwwx.miamidade.gov/Apps/RER/ePermittingMenu/Home/PermitHistoryInquiry?PERM=1993017797

e-Permitting







Building Permit Selection Menu

Please note certain inspections will be conducted virtually.

When entering your inspection request You must enter a contact name and telephone number.

Your assigned inspector will be contacting you with specific instructions about the inspection.

Effective July 22nd, 2004, the web application has been changed as follows:

The option to cancel inspections from **today's route** has been modified to allow cancellation from **6:00 am to 8:00 am only**

Please make one selection, enter the required information (shown in **bold** lettering) and click the **Submit** button or press the **Tab** key and then press **Enter**.

\bigcirc	Permit Inspection Request (Permit Number)							
\bigcirc	ancel Inspections Requested Today (Permit Number)							
\bigcirc	Cancel Inspections from Today's Route (Permit Number)							
\bigcirc	Permit Inspection History (Permit Number)							
\bigcirc	Request Fire Inspection/History (Permit or Fire Municipal Number)							
\bigcirc	Permit History Inquiry (Permit Number)							
\bigcirc	Master Subsidiary Permit Cross-Reference (Permit Number)							
\bigcirc	Permit Fees (Process Number)							
\bigcirc	Permit Application History (Process Number)							
\bigcirc	Process/Permit Number Cross-Reference (Address)							
\bigcirc	Open Master Permits (Address)							
\bigcirc	Contractor Permit Inquiry (C or T followed by Contractor or Qualifier No.)							
\bigcirc	Permit Inspection Holds (Permit Number)							
\bigcirc	Permit Outstanding Requirements (Permit Number)							
\bigcirc	O Permit Project Status (Permit Number)							
	Open Permits by Folio (Folio Number)							
	Forting and in the second second second							
	Enter required information here:							
	3350280010010							
	I'm not a robot							
	reCAPTCHA							
	Privacy - Terms							
	Submit Reset							

For Address Format click here



OFFICE OF THE PROPERTY APPRAISER

Summary Report

Generated On: 09/12/2024

PROPERTY INFORMATIO	N
Folio	33-5028-001-0010
Property Address	15610 SW 89 AVE PALMETTO BAY, FL 33157-1907
Owner	DAVID A PACK &W CHRISTINE M
Mailing Address	15610 SW 89 AVE MIAMI, FL 33157-1907
Primary Zone	0100 SINGLE FAMILY - GENERAL
Primary Land Use	0101 RESIDENTIAL - SINGLE FAMILY : 1 UNIT
Beds / Baths /Half	3/2/0
Floors	1
Living Units	1
Actual Area	1,968 Sq.Ft
Living Area	1,572 Sq.Ft
Adjusted Area	1,734 Sq.Ft
Lot Size	8,470 Sq.Ft
Year Built	1978

ASSESSMENT INFORMATION			
Year	2024	2023	2022
Land Value	\$335,370	\$279,475	\$207,610
Building Value	\$186,925	\$200,676	\$192,266
Extra Feature Value	\$34,234	\$34,610	\$34,986
Market Value	\$556,529	\$514,761	\$434,862
Assessed Value	\$239,564	\$232,587	\$225,813

BENEFITS INFORMATIO	N			
Benefit	Туре	2024	2023	2022
Save Our Homes Cap	Assessment Reduction	\$316,965	\$282,174	\$209,049
Homestead	Exemption	\$25,000	\$25,000	\$25,000
Second Homestead	Exemption	\$25,000	\$25,000	\$25,000

Note: Not all benefits are applicable to all Taxable Values (i.e. County, School Board, City, Regional).

SHORT LEGAL DESCRIPTION
CORAL REEF HOMESITES PB 45-94
LOT 1 BLK 1
LOT SIZE 76.680 X 110
OR 19167-3653 062000 1
F/A/U 30-5028-001-0010



ALTERNATION AND DESCRIPTION OF THE PERSON NAMED IN COLUMN 1			
TAXABLE VALUE INFORMATION			
Year	2024	2023	2022
COUNTY			
Exemption Value	\$50,000	\$50,000	\$50,000
Taxable Value	\$189,564	\$182,587	\$175,813
SCHOOL BOARD			
Exemption Value	\$25,000	\$25,000	\$25,000
Taxable Value	\$214,564	\$207,587	\$200,813
CITY			
Exemption Value	\$50,000	\$50,000	\$50,000
Taxable Value	\$189,564	\$182,587	\$175,813
REGIONAL			
Exemption Value	\$50,000	\$50,000	\$50,000
Taxable Value	\$189,564	\$182,587	\$175,813

SALES INFORM	MATION		
Previous Sale	Price	OR Book- Page	Qualification Description
06/01/2000	\$155,000	19167- 3653	Sales which are qualified
12/01/1995	\$0	17102- 0186	Sales which are disqualified as a result of examination of the deed
08/01/1989	\$115,000	14243- 2892	Sales which are qualified

The Office of the Property Appraiser is continually editing and updating the tax roll. This website may not reflect the most current information on record. The Property Appraiser and Miami-Dade County assumes no liability, see full disclaimer and User Agreement at http://www.miamidade.gov/info/disclaimer.asp

<u>Home</u> > <u>services</u> > <u>data_bulky</u> (<u>FeatureServer</u>) > <u>data_bulky</u> > <u>query</u>

API Reference

Query: data_bulky (ID: 0)

Where:	FOLIO_NUMBER = 3350280010010 OR PROPERTY_ADDRESS like '%15610 SW 89TH AVE
Object IDs:	
Time:	
Result Type:	None v
Out Fields:	*
Return IDs Only:	○True ● False
Return Unique IDs Only:	○ True ● False
Return Count Only:	○ True ● False
Return Distinct Values:	○ True ● False
Cache Hint	○ True ● False
Order By Fields:	
Group By Fields (For Statistics):	
Output Statistics:	
Having:	
Result Offset:	
Result Record Count:	
SQL Format:	none v
Format:	HTML ✓
Query (GET) Query (POST	

results: 1

PROPERTY_ADDRESS: 15610 SW 89 AVE Palmetto Bay FL 331571907

FOLIO_NUMBER: 3350280010010

OWNER: DAVID A PACK &W CHRISTINE M

OWNER_PHONE:

LEGAL_DESC: CORAL REEF HOMESITES PB 45-94

WORK_ORDER: 27270000 SUFFIX: 0E-18

ORDER_DATE: 2/13/2020 12:00:00 AM

PICKUP_DATE: 2020-02-18

REASON_CODE: 33

REQUEST_DATE: 2/13/2020 12:00:00 AM

BILL_DATE: 2020-02-18

STATUS_CODE: FR-FREE BULKY ORDER WAS ALREADY PICKED UP - CLOSED

ESTIMATED_YARDS: 0E-18

BILLED_YARDS: 0E-18 BULKY_FEE: 0

BULKY_PAID: 0.00

TOTAL_DUE: 0

ObjectId: 467980

<u>Home</u> > <u>services</u> > <u>data_complaints</u> (<u>FeatureServer</u>) > <u>data_complaints</u> > <u>query</u>

API Reference

Query: data_complaints (ID: 0)

Where:	FOLIO_NUMBER = 3350280010010 OR PROPERTY_ADDRESS like '%15610 SW 89TH AVE
Object IDs:	
Time:	
Result Type:	None v
Out Fields:	*
Return IDs Only:	○ True ● False
Return Unique IDs Only:	○ True ● False
Return Count Only:	○ True ● False
Return Distinct Values:	○ True ● False
Cache Hint	○ True ● False
Order By Fields:	
Group By Fields (For Statistics):	
Output Statistics:	
Having:	
Result Offset:	
Result Record Count:	
SQL Format:	none v
Format:	HTML ✓
Query (GET) Query (POST	

No results found.

 $\underline{\mathsf{Home}} > \underline{\mathsf{services}} > \underline{\mathsf{data_judgement}} \ (\underline{\mathsf{FeatureServer}}) > \underline{\mathsf{data_judgement}} > \underline{\mathsf{query}}$

API Reference

Query: data_judgement (ID: 0)

Where:	FOLIO_NUMBER = 3350280010010 OR PROPERTY_ADDRESS like '%15610 SW 89TH AVE
Object IDs:	
Time:	
Result Type:	None v
Out Fields:	*
Return IDs Only:	○ True ● False
Return Unique IDs Only:	○ True ● False
Return Count Only:	○ True ● False
Return Distinct Values:	○ True ● False
Cache Hint	○ True ● False
Order By Fields:	
Group By Fields (For Statistics):	
Output Statistics:	
Having:	
Result Offset:	
Result Record Count:	
SQL Format:	none v
Format:	HTML ✓
Query (GET) Query (POST	

No results found.

<u>Home</u> > <u>services</u> > <u>data_accounts</u> (<u>FeatureServer</u>) > <u>data_accounts</u> > <u>query</u>

API Reference

Query: data_accounts (ID: 0)

Where:	FOLIO_NUMBER = 3350280010010 OR PROPERTY_ADDRESS like '%15610 SW 89TH AVE
Object IDs:	
Time:	
Result Type:	None v
Out Fields:	*
Return IDs Only:	○ True ● False
Return Unique IDs Only:	○ True ● False
Return Count Only:	○ True ● False
Return Distinct Values:	○ True ● False
Cache Hint	○ True ● False
Order By Fields:	
Group By Fields (For Statistics):	
Output Statistics:	
Having:	
Result Offset:	
Result Record Count:	
SQL Format:	none 🕶
Format:	HTML •
Query (GET) Query (POST	

results: 1

ACCOUNT_NO: 11841668

PROPERTY_ADDRESS: 15610 SW 89 AVE MIAMI FL 331571907

FOLIO_NUMBER: 3350280010010

OWNER: DAVID A PACK &W CHRISTINE M

OWNER_PHONE:

OCCUPANT_NAME:

OCCUPANT_PHONE: 0

SERVICE_DATE: 8/5/1987 4:00:00 AM

LEGAL_DESC: CORAL REEF HOMESITES PB 45-94
MAILING_ADDRESS: 15610 SW 89 AVE MIAMI FL 331571907

LAND_USE_CODE: 1

TAX_UNITS: 1
WASTE UNITS: 1

ACCOUNT_STATUS: ACTIVE

CREATION_DATE: 1987-08-05

ACCOUNT_PROCESS_TYPE: HH-HOUSEHOLD

WCS_ACC_TYPE_DATE: 1987-10-26
PICKUP_DAYS: TUE AND FRI

GARBAGE_ROUTE: 6203
BULKY_BOOK: 18
TOTAL_UNPAID_BULKY_AMOUNT: 0
TOTAL_DELINQUENT_AMOUNT: 0
TOTAL_JUDGEMENT_AMOUNT: 0

WCS_ACC_HANDICAP:

BILLING_STATUS: T-BILLED VIA PROPERTY TAX

FREE_BULKY_YARDAGE: 50
FREE_BULKY_TRIPS: 2
OUT_OF_SERVICE_AREA: N

LAST_BILL_DATE:

PRIOR_YEAR_UNPAID_AMOUNT: 0
PRIOR_YEAR_SERV_TAX_AMOUNT: 0
PRIOR_YEAR_PENALTY_AMOUNT: 0

PRIOR_PENALTY_DATE:

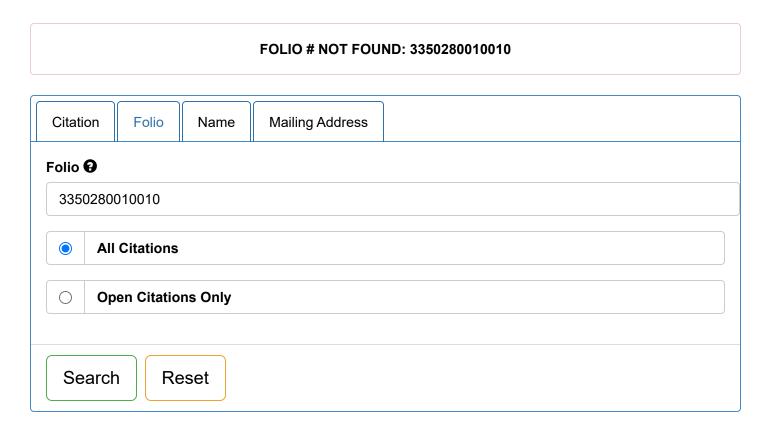
MONTH_DELINQUENT_AMOUNT: 0
CURRENT_PENALTY_AMOUNT: 0

PENALTY DATE:

0 CURRENT_SERV_TAX_AMOUNT: CURRENT_FEE_AMOUNT: 0 0 BAD_CHECK_FEE_AMOUNT: 0 AMOUNT_PAID: 0 CREDIT_BALANCE_AMOUNT: 0 TOTAL AMOUNT DUE: SERVICE_ITEM_CODE: UH DISTRICT: 8

ObjectId: 177070

CODE ENFORCEMENT ONLINE SYSTEM



Please be advised:

The Clerk of the Court and Comptroller of Miami-Dade County makes every effort to ensure the accuracy of the following information; however it makes no warranties or representations whatsoever regarding the completeness, accuracy, or timeliness of such information and data. Information on this website has been posted with the intent that it be readily available for personal and public non-commercial (educational) use and to provide the public with direct online access to information in the Clerk and Comptroller's Office information systems. Other than making limited copies of this website's content, you may not reproduce, retransmit, redistribute, upload or post any part of this website, including the contents thereof, in any form or by any means, or store it in any information storage and retrieval system, without prior written permission from the Clerk and Comptroller's Office. This website does not provide legal advice of any kind. If you require legal advice, please consult a qualified attorney of your choosing.

Service through the Clerk and Comptroller's electronic access is not the official record of the Clerk and Comptroller. In order to assure the accuracy of the data or information, the Clerk and Comptroller's office should be consulted regarding the Official Court Record.

If you are interested in obtaining permission to reproduce, retransmit or store any part of this website beyond that which you may use for personal use, as defined above, visit our Web API Services (https://www2.miamidadeclerk.gov/Developers). You can review the complete Miami-Dade County Disclaimer (https://www8.miamidade.gov/global/disclaimer/disclaimer.page).

General

Code Enforcement Home (default.aspx)

e-Permitting







Error during processing.

Read error message below and click **reset** to go back to Selection Menu.

ADDRESS NOT FOUND ...ENTER NEW ADDRESS

Reset

BLDG Home Page | BLDG Main Menu | BLDG Permit Menu | BLDG Plan Processing Menu

Home | Using Our Site | About | Phone Directory | Privacy | Disclaimer

E-mail your comments, questions and suggestions to Webmaster
This page was last edited on: February 23, 2004

Web Site © 2004 Miami-Dade County. All rights reserved.

;

e-Permitting







Building Permit Selection Menu

Please note certain inspections will be conducted virtually.

When entering your inspection request You must enter a contact name and telephone number.

Your assigned inspector will be contacting you with specific instructions about the inspection.

Effective July 22nd, 2004, the web application has been changed as follows:

The option to cancel inspections from **today's route** has been modified to allow cancellation from **6:00 am to 8:00 am only**

Please make one selection, enter the required information (shown in **bold** lettering) and click the **Submit** button or press the **Tab** key and then press **Enter**.

\bigcirc	Permit Inspection Request (Permit Number)						
\bigcirc	Cancel Inspections Requested Today (Permit Number)						
\bigcirc	Cancel Inspections from Today's Route (Permit Number)						
\bigcirc	Permit Inspection History (Permit Number)						
\bigcirc	Request Fire Inspection/History (Permit or Fire Municipal Number)						
\bigcirc	Permit History Inquiry (Permit Number)						
\bigcirc	Master Subsidiary Permit Cross-Reference (Permit Number)						
\bigcirc	Permit Fees (Process Number)						
\bigcirc	Permit Application History (Process Number)						
\bigcirc	Process/Permit Number Cross-Reference (Address)						
	Open Master Permits (Address)						
\bigcirc	Contractor Permit Inquiry (C or T followed by Contractor or Qualifier No.)						
\bigcirc	Permit Inspection Holds (Permit Number)						
\bigcirc	Permit Outstanding Requirements (Permit Number)						
\bigcirc	Permit Project Status (Permit Number)						
\bigcirc	Open Permits by Folio (Folio Number)						
	Enter required information here: 15610 SW 89TH						
	I'm not a robot reCAPTCHA Privacy - Terms						
	Submit Reset						

For Address Format click here

Building



Open Master Permits Inquiry

Date: 09/12/2024

Folio Number:	3350280010010	Address:	15610 SW 89 AVE
---------------	---------------	----------	-----------------

Permit Number:	1993223583	Permit Type:	ELEC	Issue Date:	5/26/1993
Categories:	0002				

Permit Number:	<u>1993017797</u>	Permit Type:	BLDG	Issue Date:	10/21/1992
Categories:	0107				

Get another Folio Status

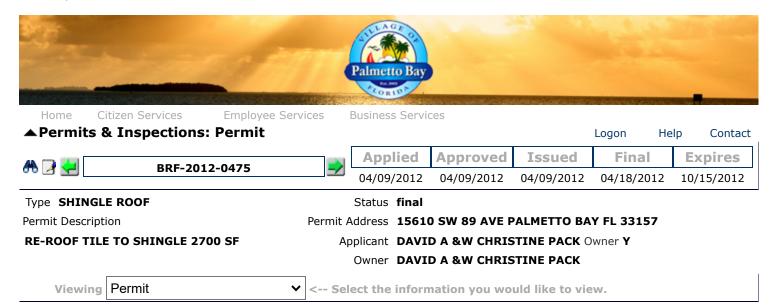
Top of Page

Home | Online Services | Permits | Fees | Performance Statistics | Contact Us

Plans Tracking | Today's Routes & Results | Track Enforcement | Pay Re-inspection

E-mail your comments, questions and suggestions to <u>Webmaster</u>
This page was last edited on: August 2015

13/09/2024, 13:22 Permit



Details

RESIDENTIAL/COMMERCIAL RESIDENTIAL

CHARGE UP FRONT FEE? N

EXPRESS PERMIT? Y

OF SKYLIGHT 0

OF RE-WORK 0

OF SQ FT 0

OF SQ FT SHINGLE 2700

/FLAT/METAL 2700

ESTIMATED COST VALUE 10000

CHARGE ESTIMATED COST

VALUE?

OF SMALL PAGES 9

OF LARGE PAGES 0

OF WASTE CONTAINER 0

CHARGE TECHNOLOGY FEE? Y

CHARGE CONCURRENCY FEE? Y

CHARGE FS DBPR FBC? Y

CHARGE FS DCA FBC? Y

13/09/2024, 13:22 Permit



Status final

▲Permits & Inspections: Permit

NEW OUTBUILDING / SWIMMING POOL,

AA 📝 🖊 ZLG-2006-0395

Applied Approved Issued Final Expires 03/29/2006 04/27/2006 04/27/2006 04/27/2006 02/17/2007

Logon

Help

Contact

Type LEGACY CONVERSION

Permit Description

DECK & SPA /

Permit Address 15610 SW 89 AVE PALMETTO BAY FL 33157 Applicant ARTISTIC POOLS OF MIAMI, INC. Owner N

Owner DAVID A &W CHRISTINE PACK

Viewing Permit ✓ <-- Select the information you would like to view.
</p>

Sub Permit #	Туре	Address	Status	
ZLG-2006-2676	LEGACY CONVERSION	15610 SW 89 AVE PALMETTO BAY FL 33157	final	
ZLG-2006-3686	LEGACY CONVERSION	15610 SW 89 AVE PALMETTO BAY FL 33157	final	

Details

LEGACY PERMIT NUMBER B-2006-3939

LEGACY PERMIT TYPE BUILDING

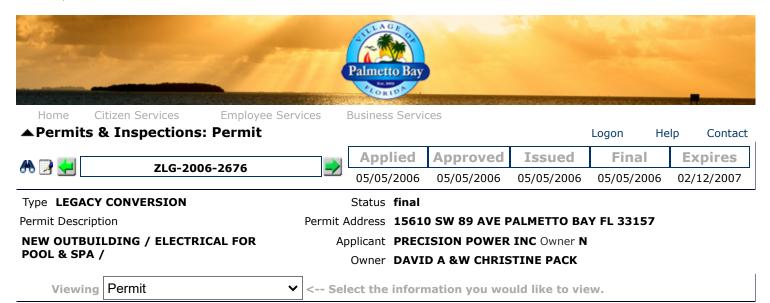
OF SQ FT 340

CONSTRUCTION VALUE 15000

USE TYPE RESIDENTIAL

LEGACY STATUS CLOSED

13/09/2024, 13:22 Permit



Master Permit # ZLG-2006-0395

Details

LEGACY PERMIT NUMBER EL-2006-1724

LEGACY PERMIT TYPE ELECTRICAL

CONSTRUCTION VALUE 800

USE TYPE RESIDENTIAL

LEGACY STATUS CLOSED

13/09/2024, 13:24 Permit



Details

LEGACY PERMIT NUMBER ME-2006-1277

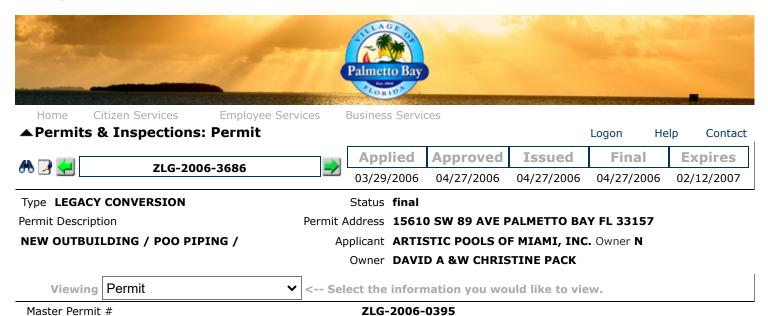
LEGACY PERMIT TYPE MECHANICAL

CONSTRUCTION VALUE 5847

USE TYPE RESIDENTIAL

LEGACY STATUS CLOSED

13/09/2024, 13:25 Permit



Details

LEGACY PERMIT NUMBER PL-2006-1406

LEGACY PERMIT TYPE PLUMBING

CONSTRUCTION VALUE 0.00

USE TYPE RESIDENTIAL

LEGACY STATUS CLOSED

13/09/2024, 13:25 Permit



Details

LEGACY PERMIT NUMBER PL-2006-1466

LEGACY PERMIT TYPE PLUMBING

OF SQ FT 0

CONSTRUCTION VALUE 1500

USE TYPE **RESIDENTIAL**

LEGACY STATUS CLOSED



Miami-Dade County Special Assessment Districts Division 111 NW 1st Street, Suite 1510 Miami, FL 33128

T 305-375-2702 F 305-375-3338

September 12, 2024

Folio No.: 3350280010010

Address: 15610 SW 89TH AVE, PALMETTO BAY, 33157

To Whom It May Concern:

This is to advise you that currently there are no special assessments or liens placed on the subject property by a special taxing district. This does not mean that the property is clear of any pending Special Taxing Districts or other Miami-Dade County, Community Development District, or privately placed liens. Court records should be reviewed to determine if other Miami-Dade County liens have been filed. Additionally, this property lies within the municipality of PALMETTO BAY and is therefore subject to municipal assessments and liens.

If you have any questions or need additional information, please contact the Special Assessment Districts Division at (305) 375-2702 or by email at special.taxing@miamidade.gov or stdp@miamidade.gov.

Sincerely,

Nadine M. Blake Special Taxing Districts Supervisor Special Assessment Districts Division

*In preparation of this letter, every effort has been made to offer the most current, correct, and clearly expressed information possible. Nevertheless, inadvertent errors in information may occur. In particular but without limiting anything here, Miami-Dade County and its authorized agents disclaim any responsibility for typographical errors and accuracy of the information that may be contained in the letter. The information and data included in this letter has been compiled by Miami-Dade County staff from a variety of sources, and are subject to change without notice to the User. Miami-Dade County and its authorized agents make no warranties or representations whatsoever regarding the quality, content, completeness, suitability, adequacy, sequence, accuracy, or timeliness of such information and data.

13/09/2024, 13:21 Permit



WINDOWS/DOORS Type (RESIDENTIAL/COMM)

Permit Description

REPLACEMENT OF (12)WINDOWS & (5)DOORS F.B.C. 7th Edition (2020) Status final

04/13/2022

Permit Address 15610 SW 89 AVE PALMETTO BAY FL 33157 Applicant DAVID A &W CHRISTINE PACK Owner Y

04/20/2022

04/21/2022

05/25/2022

11/21/2022

Owner DAVID A &W CHRISTINE PACK

Viewing Permit <-- Select the information you would like to view.

Details

RESIDENTIAL/COMMERCIAL RESIDENTIAL

VALUE OF WORK LESS THAN \$1000

CHARGE UP FRONT FEE? N

EXPRESS PERMIT? N

OF RE-WORK 0

OF TRADES 0

OF OPENINGS 17

CHARGE ESTIMATED COST VALUE?

ESTIMATED COST VALUE 17405

OF SQ FT 0

OF SMALL PAGES 0

OF LARGE PAGES 0

CHARGE TECHNOLOGY FEE? N

CHARGE CONCURRENCY FEE? N

CHARGE FS DBPR FBC? Y

CHARGE FS DCA FBC? Y

Waste Fee Certification Request

Mail completed request and a check or money order for \$60.00 payable to:

Miami Dade Solid Waste Management

33-5028-001-0010

2525 Northwest 62nd Street 5th Floor Miami, Florida 33147 (SUBMIT WITH SELF-ADDRESSED STAMPED ENVELOPE) Certifications will not be faxed.

15610 SW 89 AVE

Property Address:

Property owner:	DAVID PACK		Plat book:		Page:		
Legal Description	:						
Requested by: Company Name	STELLAR INNOVAT	IONS File Numbe	r:		Phone.		
↓ OFFICE USE ONLY: DEPARTMENT OF SOLID WASTE MANAGEMENT ↓							
	unt Number (If Applicable):	2 <u>Not</u>	Serviced By Dade	County (Reason If Nec	essary)		
1	1841668						
3.	3. Current Waste Fees are included with Property Tax for the period of 10-01-23 TO 09-30-24						
4.	PAYABLE TO THE N	MIAMI-DADE DEP	ARTMENT OF SO	OLID WASTE MANAG	SEMENT		
7.	Amount:	Date of Service:		Servi	ce:		
	\$						
	\$		<u> </u>				
	\$						
	\$ 		_				
	\$						
			<u> </u>				
	 -						
Total				s (with the exception of			
		ier 50 aays, piease s	uomii anoiner wasi	te Fee Certification Req	uest.		
	te is collected by the Departme ease call (305) 594-1630 to ver				the curbside at the time		
	JUDGMENTS PAYABI						
5.				THIS REQUEST*	***** 		
	Phone #:	Special M	aster:	Parcel #:			
NONE X							
6.	CITATIO	NS FOR SOLID W	ASTE CODE VIO	LATIONS			
0.	If Box i	s marked "YES'	SEE ATTACH	IED FORM			
		YES	NC) X			
	TOTAL AMOUNT DUE SU			-	S RECEIVED		
	Any charges noted in items	3,4,5, & 6 should be	paid directly to the	e agency or person note			
		PHANIE SEY		08-20-2024			
	S	ΓΕΡΗΑΝΙΕ SEYMO	JUK				

Waste fees that are not included on the tax roll are billed directly by the Department of Solid Waste Management. When certification of

waste fees is requested, the property is researched to verify that all fees have been properly assessed.