

Prop	perty Information	<b>Request Information</b>	Update Information
File#:	24-2205017	Requested Date: 08/05/2024	Update Requested:
Owner:	Romeo Homes Kansas LLC	Branch:	Requested By:
Address 1:	11256 North Madison Avenue	Date Completed:	Update Completed:
Address 2:		# of Jurisdiction(s):	
City, State Zip	: Kansas City, MO 64155	# of Parcel(s): 1	

## Notes

CODE VIOLATIONS	Per Kansas City Department of Zoning there are no Code Violation cases on this property.
	Collector: Kansas City Payable Address: 414 E. 12th Street Kansas City, MO 64106 Business# 816-513-1313
PERMITS	Per Kansas City Building Department there are Open Permit's on this property.
	Permit# CPEM-200024251 Permit Type: Electrical
	Permit# CPMP-200024160 Permit Type - Mechanical
	Permit# CPPM-200018366 Permit Type: With Gas Service
	Collector: Kansas City Payable Address: 414 E. 12th Street Kansas City, MO 64106 Business# 816-513-1313
SPECIAL ASSESSMENTS	Per Kansas City Department of Finance there are no Special Assessments/liens on the property.
	Collector: Kansas City Payable Address: 414 E. 12th Street Kansas City, MO 64106 Business# 816-513-1313
DEMOLITION	NO
UTILITIES	<ul> <li>Water &amp; Sewer</li> <li>Account #: N/A</li> <li>Payment Status: N/A</li> <li>Status: Pvt &amp; Non-Lienable</li> <li>Amount: N/A</li> <li>Good Thru: N/A</li> <li>Good Thru: N/A</li> <li>Account Active: Yes</li> <li>Collector: KC Water</li> <li>Payable: 4800 E. 63rd St. Kansas City, MO 64130</li> <li>Business # 816-513-0285</li> <li>UNABLE TO PROVIDE INFORMATION TO THIRD PARTIES. HOMEOWNERS AUTHORIZATION REQUIRED.</li> <li>Garbage:</li> </ul>
	Garbage private hauler with lien status and balance unknown.

Home Help

Property Search > Search Results > Property Summary

Clay County,

Missouri

	1				1					
Parcel Number	09520000	0600500	Property A	ddress	11256 N	MADISON	N AVE MO	) , KANSAS CITY, N	10 00000	
General Informatio	-									
Property Description				OL HIGHLANDS	-	AT LT 108				
Property Category				and Improveme						
Status				, Locally Assess	sed					
Tax Code Area			128							
Property Character	ristics									
No Property Charact		ind								
<b>_</b>										
Parties	Davaant									Ciner
Role	Percent N			Address			NCTON	DE 10002 2742 U		Since
Taxpayer	++		S KANSAS LLC					DE 19803-3742 UI		10/04/202
Owner	100         ROMEO HOMES KANSAS LLC           y         100         LERETA CORP 2						DE 19803-3742 UI	NITED STATES	10/04/202	
Mortgage Company			2	901 CORPOR	ATE CEN	IER DR, P	OMONA,	CA 91768		11/02/202
Property Values										
Value Type				Tax Ye		Tax Y		Tax Year	Tax Year	Tax Y
,,					)23		022	2021	2020	20
Assessed Value Total	<u>, ,</u>			51,2		43,8		43,870	39,200	39,2
Taxable Value Total (	(IVR)			51,2	80	43,8	370	43,870	39,200	39,2
Events										
Effective Date	Entry Dat	e-Time		Туре		F	Remarks			
10/04/2023	2023-10-	27 18:40:00.	000	Taxpayer C	hanged	ł	by asix			
10/04/2023	2023-10-	27 15:53:00.	000	Owner Add	ed	ł	by asix			
10/03/2023	2023-10-	27 15:53:00.	000	Owner Tern	ninated	L	Load Parl	y Information from	n file by asix	
10/04/2022	2022-10-	21 18:29:00.	000	Taxpayer C	hanged	ł	by asix			
10/04/2022	2022-10-	21 18:02:00.	000	Owner Add	ed	t	by asix			
10/03/2022	2022-10-	21 18:02:00.	000	Owner Tern	ninated	L	Load Part	y Information fron	n file by asix	
10/04/2021	2021-10-	20 18:50:00.	000	Taxpayer C	hanged	ł	by asix			
10/04/2021	2021-10-	20 18:14:00.	000	Owner Add	ed	ł	by asix			
10/03/2021	2021-10-	20 18:14:00.	000	Owner Tern	ninated	l	Load Part	y Information from	n file by asix	
10/15/2020	2020-10-	29 19:08:00.	000	Taxpayer C	hanged	t	by asix			
10/15/2020	2020-10-	29 17:25:00.	000	Owner Add	ed	t	by asix			
10/14/2020	2020-10-	29 17:25:00.	000	Owner Tern	ninated	L	Load Parl	y Information fron	n file by asix	
10/18/2019	2019-10-	22 14:20:00.	000	Taxpayer C	hanged	t	by asix			
10/18/2019	2019-10-	22 13:24:00.	000	Owner Add	ed	t	by asix			
10/10/2015										

No Charges are currently due.

10/17/2019

No Charge Amounts are currently due for this property. If you believe this is incorrect, please contact our office at (816) 407-3200.

**Owner Terminated** 

Load Party Information from file by asix

Distribution of Current Taxes						
District	Amount	Voted	Non-Voted			
	Amount	Amount	Amount			
COUNTY SERVICES	67.18	0.00	67.18			
HANDICAP TAX	49.69	0.00	49.69			
HEALTH TAX	41.43	0.00	41.43			
KANSAS CITY	766.79	0.00	766.79			
KCJC TAX	91.28	0.00	91.28			

2019-10-22 13:24:00.000

05/08/2024, 16:41

Property Summary

LIBRARY TAX			149.27	0.00	149.2
MENTAL HEALTH TA	Х		41.43	0.00	41.4
NORTH KANSAS CIT	TY SCHOOL DISTRICT		2,872.24	0.00	2,872.2
STATE TAX			15.40	0.00	15.4
Receipts					
Date	Receipt No.	Amount Applied	Amount Due	Tendered	Chang
12/20/2023	<u>4568113</u>	4,094.71	4,094.71	4,094.71	0.0
12/15/2022	4317647	3,665.21	3,665.21	3,665.21	0.0
12/16/2021	4116963	3,669.47	3,669.47	3,669.47	0.0
12/21/2020	<u>3907164</u>	3,544.93	3,544.93	3,544.93	0.0
12/27/2019	3707065	3,478.80	3,478.80	3,478.80	0.0

Printable Version

Developed by Manatron/ASIX, Incorporated. @2005-2006 All rights reserved. Version 1.0.6626.23691 ■ CompassKC - City of Kansas City, MO

# **Public Information**

Search			
Code Case	~		
for			
11256 N Ma	adison		
Exact Phrase			
<b>Q</b> Search	Advanced 🗸	Reset	x Export

## Found 1 result

## Sort

Code Case Number 🗸 🗸

×

Ascending

Next () | Top () | Paging Options () | Main Menu ()

Code Case Number 11-0433309-482744

Status Complete

Type CPIN - Permit Compliance

Project Name

**Opened Date** 05/10/2011

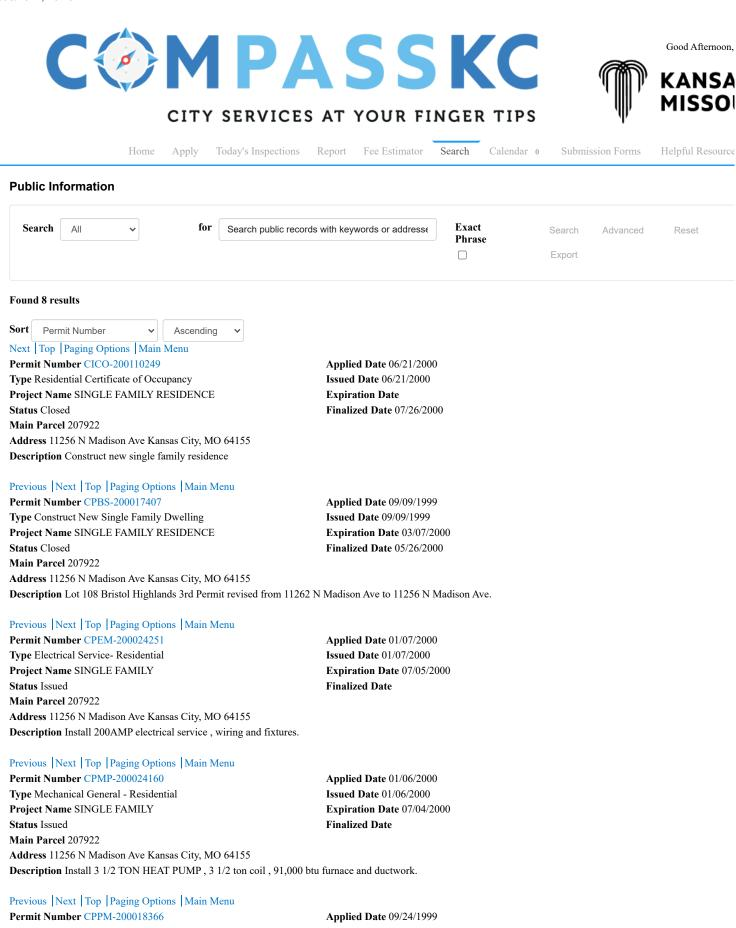
Closed Date 05/12/2011

Address 11256 N MADISON Ave Kansas City, MO 64155

Main Parcel 207922

Description DATE: 5/10/2011 EMPL\_NUM: DB3398 MEMO: RFS for a HQS. DB

**Public Information** 



Type With Gas Service- Residential Project Name SINGLE FAMILY RESIDENCE Status Issued Main Parcel 207922 Applied Date 09/24/1999 Issued Date 09/24/1999 Expiration Date 03/22/2000 Finalized Date

https://compasskc.kcmo.org/EnerGov Prod/SelfService/#/search?m=2&ps=10&pn=1&em=true&st=11256 N Madison

Applied Date 03/05/2014

Expiration Date 06/03/2014 Finalized Date 05/28/2014

Issued Date 03/05/2014

#### Address 11256 N Madison Ave Kansas City, MO 64155 Description Permit revised from 11262 N Madison Ave to 11256 N Madison Ave. Cliff 11-09-99 Previous |Next | Top | Paging Options | Main Menu

Permit Number SEEC-70194652

Type Excavation For Communications Utility Project Name INSTALL CONDUITS Status Closed

Main Parcel 229334

Address 11256 N Madison Ave Kansas City, MO 64155

**Description** Where: In Pavement in front of: 10900, 10904, 10908, 10909, 10915, 10916, 10919, 10920, 10924, 10927, 10928, 10932, 10936, 10939, 10940, 10944, 10947, 10948, 10952, 11035, 11039, 11043, 11047, 11100, 11101, 11105, 11109, 11115, 11119, 11120, 11124, 11125, 11128, 11131, 11136, 11137, 11139, 11140, 11141, 11143, 11144,...

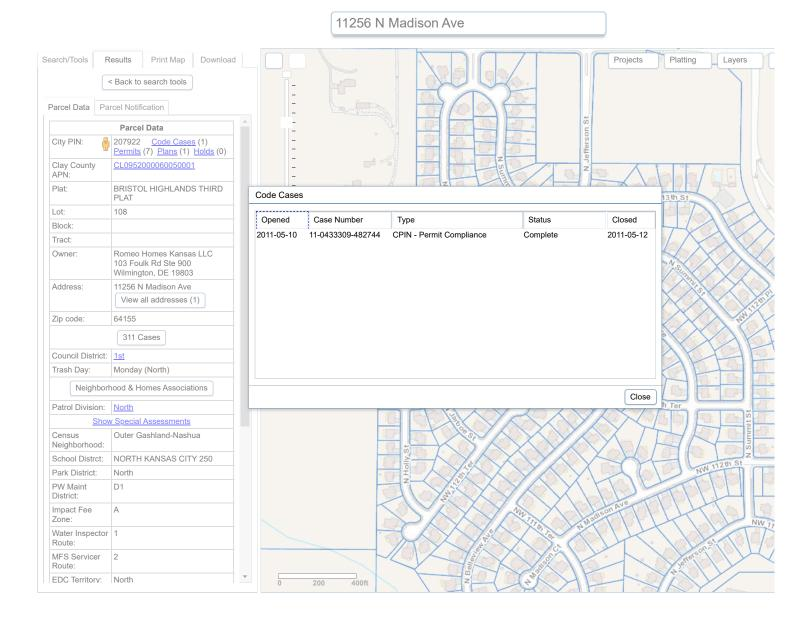
### Previous Next | Top | Paging Options | Main Menu

Permit Number SEEW-70080339Applied Date 11/15/1999Type Excavation For Water PipelineIssued Date 11/15/1999Project Name PW/ENG NON PROJECT EXCAVATIONExpiration Date 02/13/2000Status ClosedFinalized Date 01/06/2000Main Parcel 207923Address 11254 N Madison Ave Kansas City MO 64155Description WHERE: 11256 N MADISON REASON FOR EXCAVATION: NEW CONNECTION SEWERCONNECTION PERMIT NO.:\_ WATER

### Previous | Top | Paging Options | Main Menu

Permit Number WS01-162736 Type New Water Service Line - Residential Domestic Project Name 162736 Status Closed Main Parcel 207922 Address 11256 N Madison Ave Kansas City, MO 64155 Description 3/4 X 8 ; 5/8 IN Applied Date 11/10/1999 Issued Date 11/10/1999 Expiration Date 02/08/2000 Finalized Date 02/05/2007

**Results per page** 10 ♥ 1 - 8 of 8 <<< < 1 > >>



<	esults Print Map Downloa	d				Projects Platting Layers
	Parcel Data		-		i St	
City PIN:	207922 <u>Code Cases</u> (1) Permits (7) Plans (1) <u>Holds</u> (0)	-	-		le sol	
Clay County APN:	<u>CL0952000060050001</u>	-	-		Z PPZ	
Plat:	BRISTOL HIGHLANDS THIRD PLAT	Permits	-	Z		St
Lot:	108					
Block:	100	Issue Date	Permit Number	Туре	Work Class	Status
Tract:		1999-11-10	WS01-162736	WS - New Service	Residential	Closed
Owner:	Romeo Homes Kansas LLC 103 Foulk Rd Ste 900 Wilminaton, DE 10803	2000-01-07 1999-09-24 2000-06-21	CPEM-200024251 CPPM-200018366 CICO-200110249	CPPU - Electrical (Residential) CPPU - Plumbing (Residential) CPPU - Certificate of Occupancy	Electrical with Service Plumbing with Gas Service Certificate of Occupancy	Issued Issued Closed
Address:	Wilmington, DE 19803 11256 N Madison Ave	2014-03-05		PW - Excavation	(Residential) Communication	Closed
Address:	View all addresses (1)	2014-03-05 2000-01-06 1999-09-09	SEEC-70194652 CPMP-200024160 CPBS-200017407	CPPU - Mechanical (Residential) CPPU - Building (Residential)	Communication Mechanical General Single Family - New	Issued Closed
Zip code:	64155	1000 00 00	0. 20 2000 10.		enigier annig rien	- ANA
	311 Cases					
Council District:	<u>1st</u>					Y EIF
Trash Day:	Monday (North)					
Neighborh	nood & Homes Associations					Close
Patrol Division:	North					
Show	v Special Assessments					
Census Neighborhood:	Outer Gashland-Nashua			5		
School Distrct:	NORTH KANSAS CITY 250				XXXXX	zt 112th St
Park District:	North			PH S		NW 112th St
PW Maint District:	D1			- ANA	XXXI	
Impact Fee Zone:	A				Min 777 Madiso	n ANC
Water Inspector Route:	1					H St
MFS Servicer Route:	2			Bellevi	N 3ª	a senere
EDC Territory:	North		200 400		- And H	

11256 N Madison Ave

Quick Tax

Home

# **Please Note:**

**KANSAS CITY** 

MISSOURI

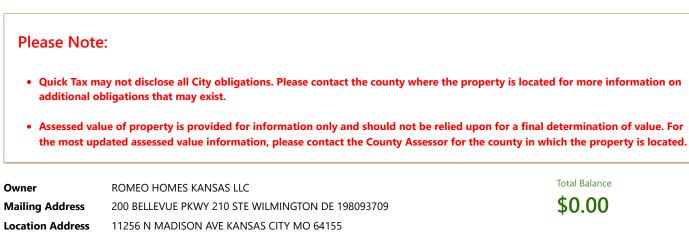
- Quick Tax may not disclose all City obligations. Please contact the county where the property is located for more information on additional obligations that may exist.
- Assessed value of property is provided for information only and should not be relied upon for a final determination of value. For the most updated assessed value information, please contact the County Assessor for the county in which the property is located.

Owner	ROMEO HOMES KANSAS LLC	Total Balance
Mailing Address	200 BELLEVUE PKWY 210 STE WILMINGTON DE 198093709	<b>\$0.00</b>
Location Address	11256 N MADISON AVE KANSAS CITY MO 64155	

### Parcel Information Active Assessments Pending Assessments Historical Assessments

County	Clay
Land	7,220
Improvements	31,980
Exempt Land	0
Exempt Improvements	0
Blvd Front Footage	0
Council District	2
	GIS Map View of Property

Quick Tax



Parcel Information **Active Assessments Pending Assessments Historical Assessments** 

There are no active special assessments for this parcel.



Quick Tax

Home

Owner

additional o <ul> <li>Assessed va</li> </ul>	ay not disclose all City obligations. Please contact the county bligations that may exist. ue of property is provided for information only and should n dated assessed value information, please contact the County	ot be relied upon for a final determination of value. Fo
are most up		
	ROMEO HOMES KANSAS LLC	Total Balance
Dwner Mailing Address		Total Balance
Dwner	ROMEO HOMES KANSAS LLC	

There are no pending special assessments for this parcel.

## **Please Note:**

- Quick Tax may not disclose all City obligations. Please contact the county where the property is located for more information on additional obligations that may exist.
- Assessed value of property is provided for information only and should not be relied upon for a final determination of value. For the most updated assessed value information, please contact the County Assessor for the county in which the property is located.

Owner	ROMEO HOMES KANSAS LLC	Total Balance
Mailing Address	200 BELLEVUE PKWY 210 STE WILMINGTON DE 198093709	\$0.00
Location Address	11256 N MADISON AVE KANSAS CITY MO 64155	

#### Parcel Information Active Assessments Pending Assessments Historical Assessments

Account Id	Assessment Type	Assmnt Date	Тах	Penalty	Interest	Credit	
1041554560	Real Estate	31-Dec-2011	\$546.38	\$0.00	\$0.00	(\$546.38)	
1041554560	Real Estate	31-Dec-2010	\$552.29	\$0.00	\$0.00	(\$552.29)	