

Property Information		Request Informa	ation	<b>Update Information</b>
File#:	24-10328613	Requested Date:	09/17/2024	Update Requested:
Owner:	D.R. HORTON, INC NEW JERSEY	Branch:		Requested By:
Address 1:	2 Rothbury Ct	Date Completed:		Update Completed:
Address 2:		# of Jurisdiction(s):		
City, State Zip	: Tinton Fall, 07753	# of Parcel(s):	1	

**Notes** 

CODE VIOLATIONS Per Tinton Falls Borough Department of Zoning there are no Code Violation cases on this property.

Collector: Tinton Falls Borough

Payable Address: 556 Tinton Avenue Tinton Falls, NJ, 07724

Business# (732) 542-3400

PERMITS Per Tinton Falls Borough Building Department there is an Open Permit on this property.

Permit# 20230612

Permit Type: New Construction

Collector: Tinton Falls Borough

Payable Address: 556 Tinton Avenue Tinton Falls, NJ, 07724

Business# (732) 542-3400

SPECIAL ASSESSMENTS Per Tinton Falls Borough Department of Finance there are no Special Assessments/liens on the property.

Collector: Tinton Falls Borough

Payable Address: 556 Tinton Avenue Tinton Falls, NJ, 07724

Business# (732) 542-3400

 $\label{toprovide} \textbf{UNABLE TO PROVIDE DOCUMENTATION TO THIRD PARTIES. } \textbf{VERBAL INFO ACQUIRED.}$ 

DEMOLITION NO

UTILITIES Water, Sewer & Garbage

This property is vacant and is not currently serviced for public utilities.

24-10328613 Page 1

OPRS Home Contact Us FAQs

Tax Board ▶ Sales Data

09/10/24				MONMOUTH				1349 TINTON FALLS		
	03/10/21		DEED REG					1	1313 1111101	R.T.F.
ВООК		PAGE	DEED DATE			.T. FEE PRICE		EXEMPT		
9703		872	08/29/24	_	9/05/24			1325	250000	
G R A N T O R	10	RIDGE AT TINT 5 KATHYS LANE GG HARBOR, N	SUITE A		G R A N T E			2040 BRIG	N, INC NEW JE GS ROAD SUIT REL, NJ 0805	ΈA
	TAX MAP	% LIST DESCR	IPTIONS					PROPERTY CL	ASSIFICATION	
BLOCK	150.03		CLASS	5		1				
LOT		8.	85		CL. 4 T)	_				
QUAL					COND	0	N			
			, A	ASSESSE	D VALUE					
YEAR AME AS DEED		LAND			BUILDIN	NGS			TOTAL	
2024		117300		0				117300		
PROPERTY LOCATION						FL	OOR AREA	YEAR BUILT		
2 ROTHBURY COURT							0	0		
REMARKS:				RATIO:						
PARCEL(S) CONVEYED AS PACKAGE DEAL			46	.92						
			ADDI	TIONAL	BLOCKS/L	OTS				
BLOCK	LOT	QUAL		LAND		Bl	BUILDINGS TOTAL			
			0					0		0
			0					0		0
			0					0		0
			0					0		0
	ALLICA DI E. CO.		0					0		0
NONUSABLE CODE			$\vdash$				ERIAL NO.			
	30								7238321	

Terms of Use Rel 2022-1

17/09/2024, 09:51 SDL Portal

## Tinton Falls Borough | 2 ROTHBURY COURT 150.03 85 - Other

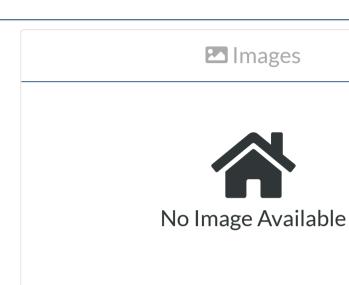
Last Updated: 9/11/2024 8:05 AM

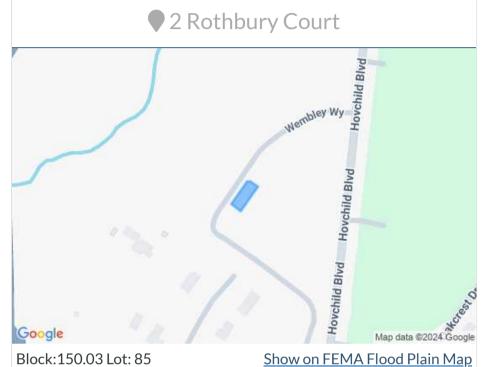


Block: 150.03 Lot: 85

Other

Section Summary





<b>A</b> Location				
Street	2 Rothbury Court			
City	Tinton Falls			
Zip	07753			
Block	150.03			
Lot	85			
Qualifier				

<b>≡</b> Details			
Building			
Land	40X105		
Acreage	0.096 acres <sup>2</sup>		
Property Class	- Other		
Last Sale Price	\$250000		
Last Sale Date	8/29/2024		

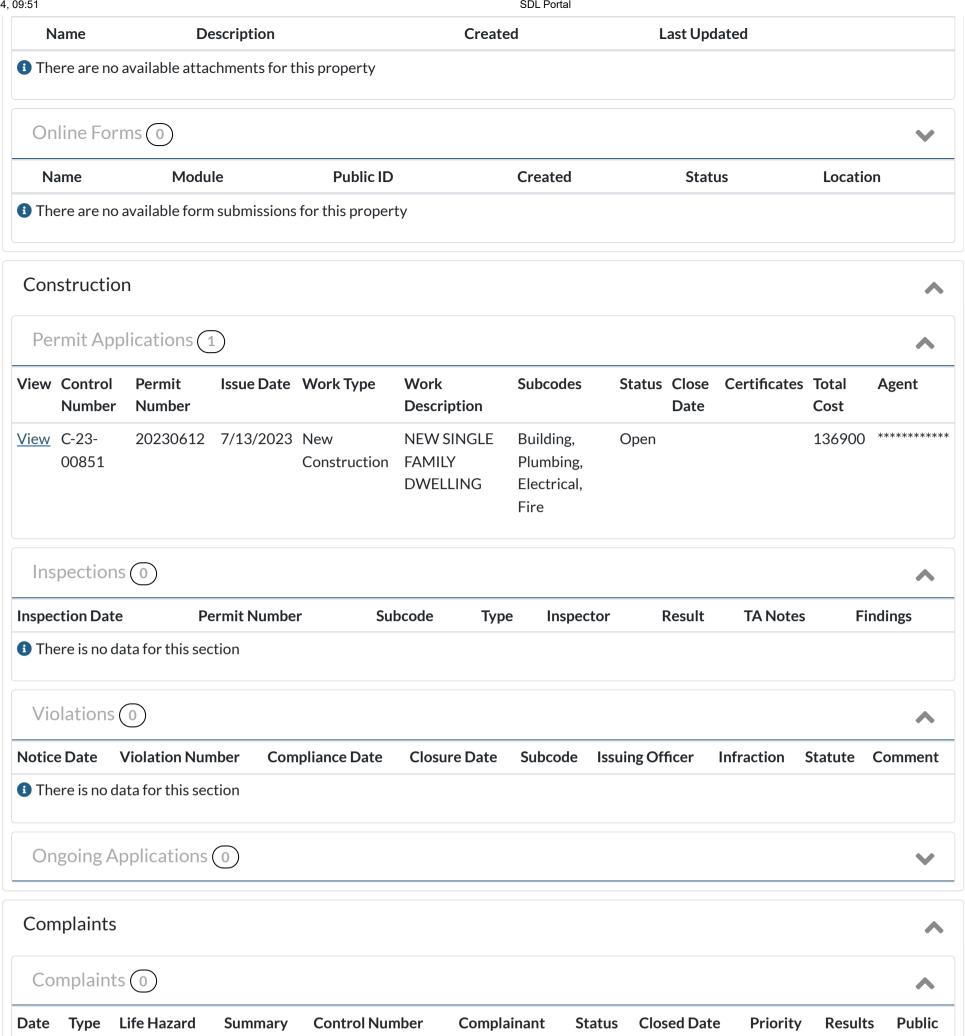
<b>GeoAreas</b>		
Ward		
Zoning	R-4	
DPW District	South - Zone 4	
Historic		
Census		

Owner		
Name	********	
Address	2040 Briggs Road Suite A	
City, State	Mt. Laurel , NJ	
Zip Code	08054	

Assessed Valuation		
Land	\$117300	
Improvements	\$0	
Total	\$117300	



17/09/2024, 09:51 SDL Portal



1 Every effort has been made to offer the most current and correct information possible. Original records may differ from the information on these pages. Verification of information on source documents is recommended.

1 There is no data for this section