17/09/2024, 09:58 SDL Portal

Tinton Falls Borough | 10 ROTHBURY COURT 150.03 89 - Other


Last Updated: 9/11/2024 8:05 AM



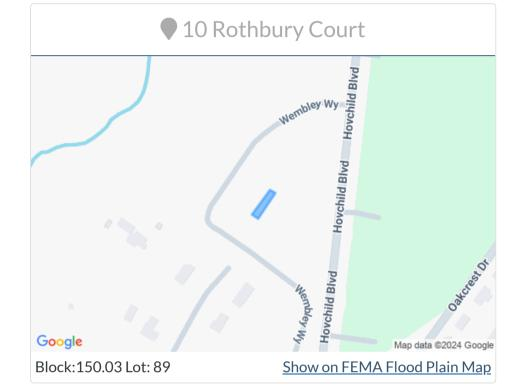
Block: 150.03 Lot: 89

Other

Section Summary



No Image Available



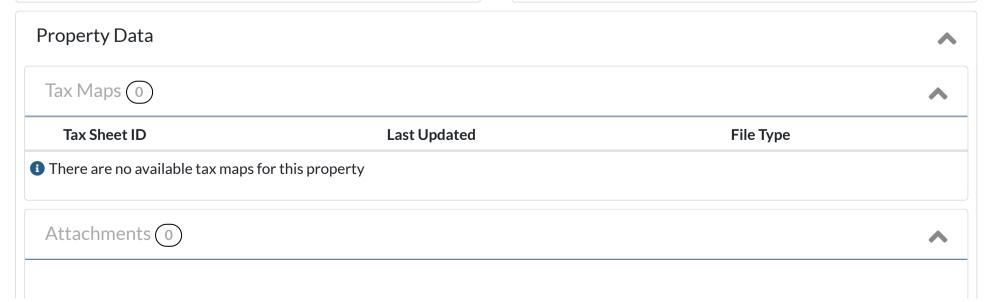




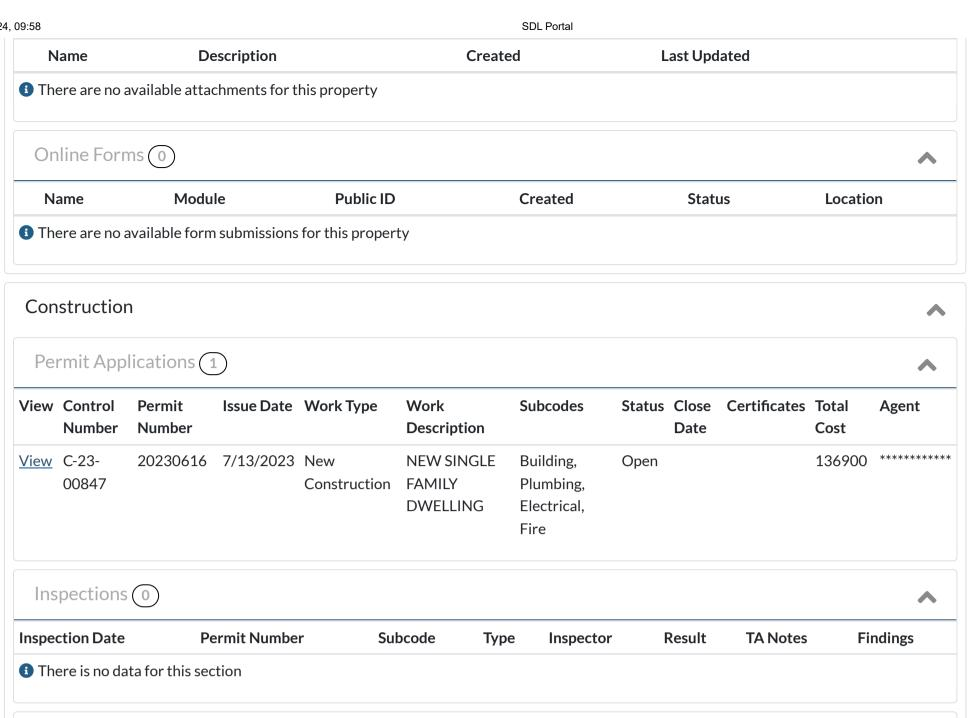
■ GeoAreas		
Ward		
Zoning	R-4	
DPW District	South - Zone 4	
Historic		
Census		

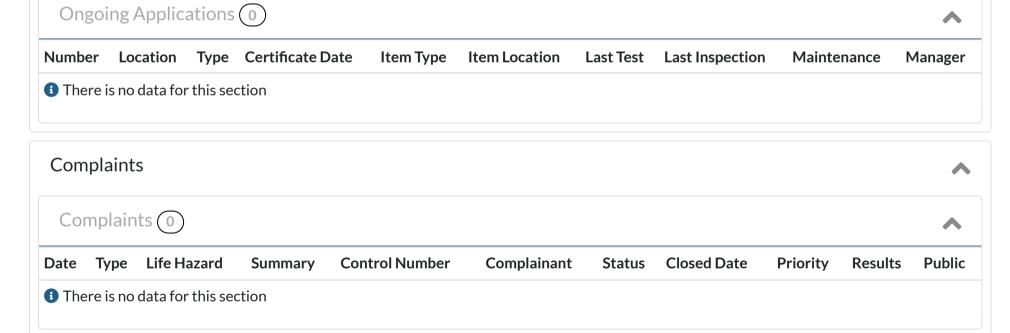
2 Owner		
Name	********	
Address	2040 Briggs Road Suite A	
City, State	Mt. Laurel , NJ	
Zip Code	08054	

Assessed Valuation		
Land	\$115400	
Improvements	\$0	
Total	\$115400	



17/09/2024, 09:58





Closure Date

Subcode

Issuing Officer

Infraction

Statute

Comment

🚯 Every effort has been made to offer the most current and correct information possible. Original records may differ from the information on these pages. Verification of information on source documents is recommended.

Violations (0)

Violation Number

1 There is no data for this section

Compliance Date

Notice Date