

Property Information		Request Information		<b>Update Information</b>
File#:	24-10328615	Requested Date:	09/17/2024	Update Requested:
Owner:	D.R. HORTON, INC NEW JERSEY	Branch:		Requested By:
Address 1:	10 Rothbury Ct	Date Completed:		Update Completed:
Address 2:		# of Jurisdiction(s):		
City, State Zip	: Tinton Fall, 07753	# of Parcel(s):	1	

**Notes** 

CODE VIOLATIONS Per Tinton Falls Borough Department of Zoning there are no Code Violation cases on this property.

Collector: Tinton Falls Borough

Payable Address: 556 Tinton Avenue Tinton Falls, NJ, 07724

Business# (732) 542-3400

PERMITS Per Tinton Falls Borough Building Department there is an Open Permit on this property.

Permit# 20230616

Permit Type: New Construction

Collector: Tinton Falls Borough

Payable Address: 556 Tinton Avenue Tinton Falls, NJ, 07724

Business# (732) 542-3400

SPECIAL ASSESSMENTS Per Tinton Falls Borough Department of Finance there are no Special Assessments/liens on the property.

Collector: Tinton Falls Borough

Payable Address: 556 Tinton Avenue Tinton Falls, NJ, 07724

Business# (732) 542-3400

DEMOLITION NO

UTILITIES Water, Sewer & Garbage

This property is vacant and is not currently serviced for public utilities.

24-10328615 Page 1

OPRS Home Contact Us FAQs

Tax Board ▶ Sales Data

DATE			COUNTY		DISTRICT	
09/10/24 MON			MONMOUTH	1349 TINTON FALLS		I FALLS
		DEED REC	GISTRATION			R.T.F.
BOOK	PAGE	DEED DATE	DATE RECORDED	R.T. FEE	PRICE	EXEMPT
9703	911	08/29/24	09/05/24	1325	250000	
G R A N T O	TIMBER RIDGE AT 1 105 KATHYS L EGG HARBOR	ANE SUITE A	G R A N T E	2040 BR	ON, INC NEW JE IGGS ROAD SUITE AUREL, NJ 08054	EΑ
	TAX MAP & LIST DES			PROPERTY (	CLASSIFICATION	
BLOCK	150.03		CLASS	1		
LOT		89	CL. 4 TYPE			
QUAL			CONDO	N		
		/	ASSESSED VALUE			
YEAR	LAND		BUILDINGS	TOTAL		AL
AME AS DEED	LAND		201221.100			
	115400		0		1154	400
AME AS DEED	115400	PROPERTY LOCATION				400 YEAR BUILT
AME AS DEED	115400	PROPERTY LOCATION LO ROTHBURY COURT			1154 FLOOR AREA 0	YEAR BUILT
AME AS DEED	115400	PROPERTY LOCATION LO ROTHBURY COURT REMARKS:	0		FLOOR AREA  O  RATI	YEAR BUILT 0
AME AS DEED	115400	PROPERTY LOCATION LO ROTHBURY COURT REMARKS: CONVEYED AS PACKAG	0 E DEAL		1154 FLOOR AREA 0	YEAR BUILT 0
2024	PARCEL(S)	PROPERTY LOCATION  10 ROTHBURY COURT  REMARKS:  CONVEYED AS PACKAG  ADDI	0 E DEAL TIONAL BLOCKS/LOTS		FLOOR AREA  O  RATI	YEAR BUILT 0 IO: 16
AME AS DEED	115400	PROPERTY LOCATION  LO ROTHBURY COURT  REMARKS:  CONVEYED AS PACKAG  ADDI  LAND	0 E DEAL TIONAL BLOCKS/LOTS	BUILDINGS	FLOOR AREA  O  RATI	YEAR BUILT 0 IO: 16 TOTAL
2024	PARCEL(S)	PROPERTY LOCATION LO ROTHBURY COURT REMARKS: CONVEYED AS PACKAG ADDI LAND 0	0 E DEAL TIONAL BLOCKS/LOTS	BUILDINGS 0	FLOOR AREA  O  RATI	YEAR BUILT 0 IO: 16 TOTAL 0
2024	PARCEL(S)	PROPERTY LOCATION  10 ROTHBURY COURT REMARKS: CONVEYED AS PACKAG ADDI LAND 0 0	0 E DEAL TIONAL BLOCKS/LOTS	BUILDINGS 0 0	FLOOR AREA  O  RATI	YEAR BUILT 0 IO: 16 TOTAL 0 0
2024	PARCEL(S)	PROPERTY LOCATION  10 ROTHBURY COURT REMARKS: CONVEYED AS PACKAG ADDI LAND 0 0 0	0 E DEAL TIONAL BLOCKS/LOTS	BUILDINGS 0 0 0	FLOOR AREA  O  RATI	YEAR BUILT 0 IO: 16 TOTAL 0 0 0
2024	PARCEL(S)	PROPERTY LOCATION  10 ROTHBURY COURT REMARKS: CONVEYED AS PACKAG ADDI LAND 0 0 0 0	0 E DEAL TIONAL BLOCKS/LOTS	BUILDINGS 0 0 0	FLOOR AREA  O  RATI	YEAR BUILT  0 IO: 16  TOTAL  0 0 0 0
AME AS DEED 2024  BLOCK	PARCEL(S)	PROPERTY LOCATION  10 ROTHBURY COURT REMARKS: CONVEYED AS PACKAG ADDI LAND 0 0 0	0 E DEAL TIONAL BLOCKS/LOTS	BUILDINGS 0 0 0 0 0	FLOOR AREA  O  RATI	YEAR BUILT 0 IO: 16 TOTAL 0 0 0

Terms of Use Rel 2022-1

SDL Portal 17/09/2024, 09:58

## Tinton Falls Borough | 10 ROTHBURY COURT 150.0389 - Other

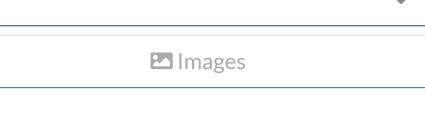
Last Updated: 9/11/2024 8:05 AM

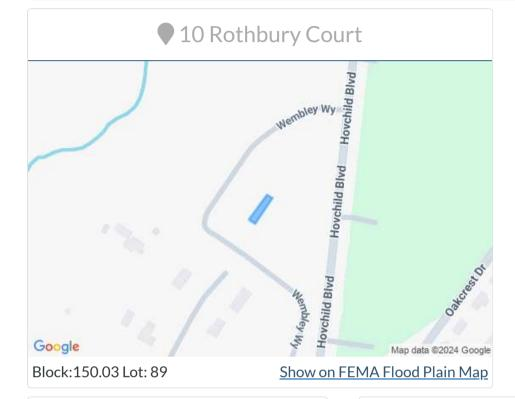


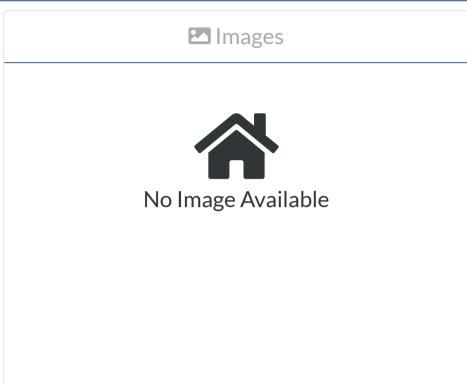
Block: 150.03 Lot: 89

Other

**Section Summary** 











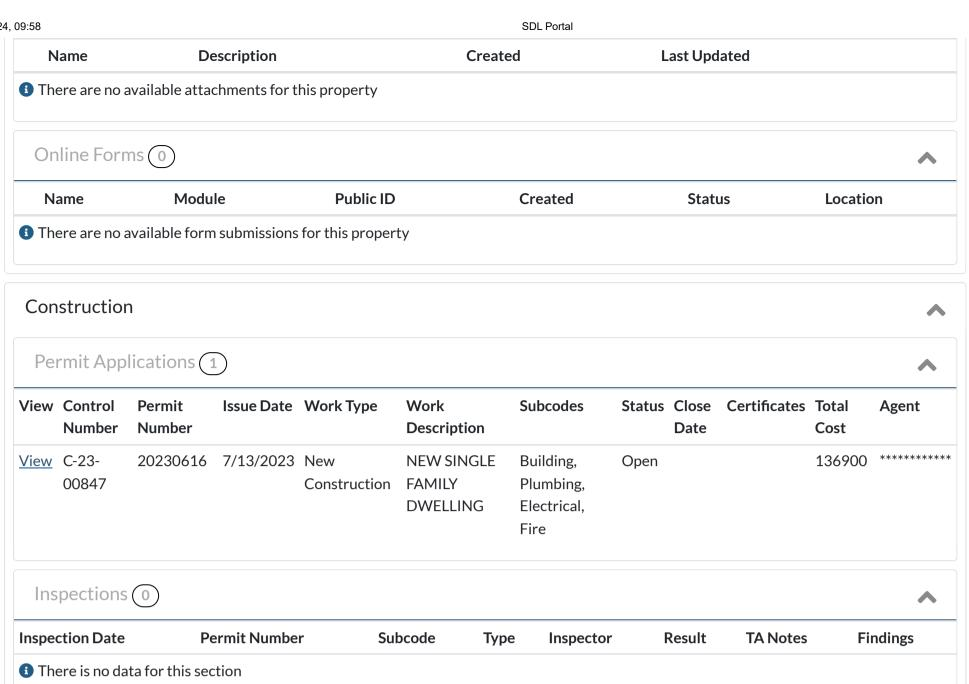
Vard	
oning	R-4
PW District	South - Zone 4
istoric	
ensus	

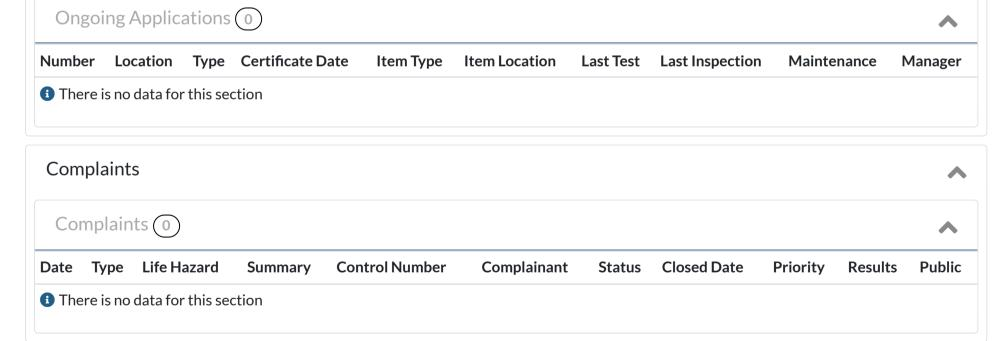
Owner			
Name	********		
Address	2040 Briggs Road Suite A		
City, State	Mt. Laurel , NJ		
Zip Code	08054		

Assessed Valuation				
Land	\$115400			
Improvements	\$0			
Total	\$115400			



17/09/2024, 09:58





**Closure Date** 

Subcode

**Issuing Officer** 

Infraction

Statute

Comment

🚯 Every effort has been made to offer the most current and correct information possible. Original records may differ from the information on these pages. Verification of information on source documents is recommended.

Violations (0)

Violation Number

1 There is no data for this section

**Compliance Date** 

**Notice Date**