

Property Information		Request Inform	ation	<b>Update Information</b>		
File#:	1111111111	Requested Date:	11/21/2024	Update Requested:		
Owner:	Kaviraj LLC	Branch:		Requested By:		
Address 1:	214 South Mcmillin St	Date Completed:		Update Completed:		
Address 2:		# of Jurisdiction(s):				
City, State Zip	: Stamford, TX 79553	# of Parcel(s):	1			

## **Notes**

CODE VIOLATIONS Per City of Stamford Department of Zoning there are No Code Violation cases on this property.

Collector: City of Stamford

Payable: 201 E McHarg St, Stamford, TX 79553

Business# 325-773-2723

PERMITS Per City of Stamford Building Department there are No Open/pending/expired Permit on this property.

Collector: City of Stamford

Payable: 201 E McHarg St, Stamford, TX 79553

Business# 325-773-2723

SPECIAL ASSESSMENTS Per Jones County Appraisal District there are No Assessments/Lien on the property.n

Collector: Jones County

Payable: PO Box 348 1137 E. Court Plaza Anson, TX 79501

Business# 325-823-2422

DEMOLITION NO

UTILITIES WATER, SEWER & TRASH

Account: # NA Payment Status: NA Status: PVT-Lienable Amount: NA

Good Thru: NA Account Active: NA Collector: Stamford Water Department

Payable: City Hall, Stamford, TX 79553

Business# (325) 773-2723

UNABLE TO PROVIDE INFO TO THIRD PARTIES. HOMEOWNER AUTHORIZATION NEEDED.

1111111111 Page 1



## Parcel ID 25553

**Property Detail** 

Tax Summary

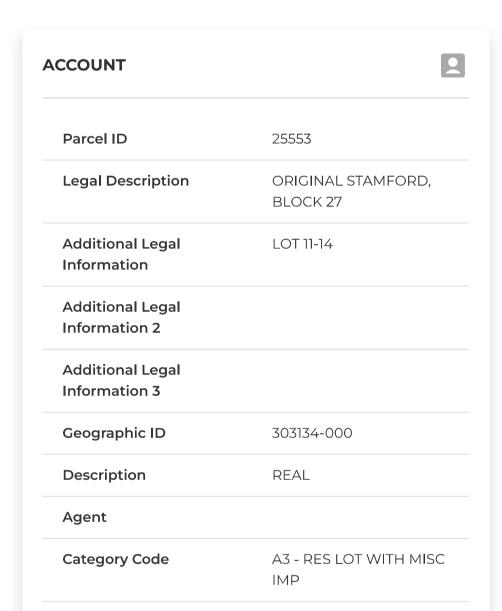
Property ID 25553 For Year 2024

Print

Notice Of Appraisal

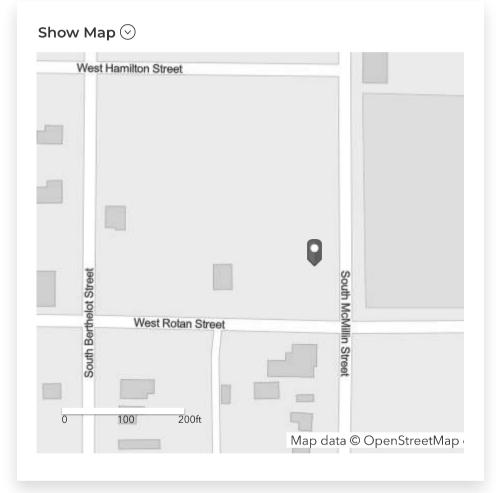
TNT Link File a Protest Return to search

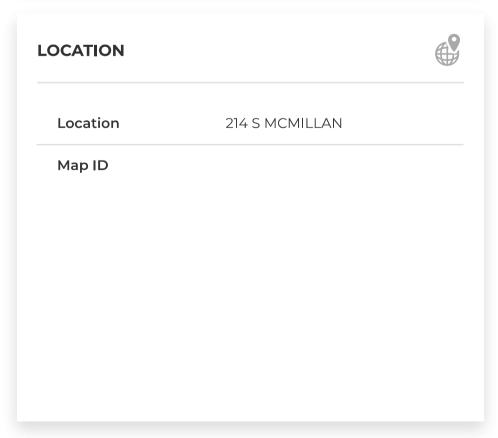
New Search



OWNER	
Owner ID	R100584
Name	PEREZ BENITO
Care of	
Mailing Address	303 S BERTHELOT STAMFORD TX 79553
% Ownership	1.000000

0.7560





**Total Acres** 



VALUES	Values shown are 2024 l	Last Sequence	}
Improver	ment Hs	0	
Improver	ment Nhs	18,120	
New Imp	rovement Hs	0	
New Imp	rovement Nhs	0	
Land Hs		0	
Land Nhs	5	3,000	
Market V	alue	21,120	
Land Mai	rket Value	0	
Ag/Timbe	er Value	0	
Market Ta	axable	21,120	
Homeste	ad Cap Loss	0	
Circuit Bı	reaker Loss	0	
Appraise	d Value	21,120	

MPROVEMENT BUILDING					
Sequence	Туре	Class	Condition % Good		
1	STG	STG1	0.500		
2	BAR N	MB2+	0.950		

Туре	Description	Acres	Sqft	Eff Front	Eff Depth	Market \
		0.1890	8250.00	50.00	165.00	750
		0.1890	8250.00	50.00	165.00	750
		0.1890	8250.00	50.00	165.00	750
		0.1890	8250.00	50.00	165.00	750
	Type	Type Description	0.1890 0.1890 0.1890	0.1890 8250.00   0.1890 8250.00   0.1890 8250.00	0.1890 8250.00 50.00   0.1890 8250.00 50.00   0.1890 8250.00 50.00	0.1890 8250.00 50.00 165.00   0.1890 8250.00 50.00 165.00   0.1890 8250.00 50.00 165.00

XING JURISDI	CTIONS			[
Entity	Description	Tax Rate	Market Value	Taxable Value
CST	CITY OF STAMFORD M&O	0.9280830	21,120	21,120
GJO	JONES COUNTY	0.5101560	21,120	21,120
GJOIS	JONES COUNTY I&S	0.0479400	21,120	21,120
HST	STAMFORD HOSPITAL DIST M&O	0.3489190	21,120	21,120



## **ROLL VALUE HISTORY** Improvements Land Market Ag/Timber Taxable Productivity Value Market Taxable Hs Cap Loss Appraised Year 0 0 2024 18,120 3,000 21,120 0 21,120 2023 18,120 2,240 0 Ο 20,360 0 20,360 Ο 0 2022 12,050 2,240 14,290 Ο 14,290 12,050 Ο 0 13,930 0 2021 1,880 13,930 2020 170 4,000 Ο 0 4,170 Ο 4,170

							ı
Deed Date	Deed Type	Description	Grantor	Grantee	Volume	Page	Num
02-10-2017	WD	WARRANT Y DEED	ALAMBAR LEWIS	PEREZ BENITO	0	0	17029
11-17-1997			STAMFOR D MILL & ELEVATOR	JONES COUNTY IN TRUST	98	691	

**DISCLAIMER:** Information provided for research purposes only. Legal descriptions and acreage amounts are for appraisal district use only and should be verified prior to using for legal purpose and or documents. Please contact the Appraisal District to verify all information for accuracy.

Contact Us	About Us	Resources	Services
1137 E. Court Plaza Anson, TX 79501	Contact Us	FAQ	Interactive Map
325-823-2422	Property Appraisal	News	Forms
jonescad@jonescad.org	Policies	Useful Links	Online Protest
	Board Members	Records   Data	Property Search
		Reports	Pay Taxes Online
		View Protest Hearings	

## **Search Property**

Keyword



