

Property Information		Request Information		<b>Update Information</b>	
File#:	BS-X01798-9055284081	Requested Date:	11/22/2024	Update Requested:	
Owner:	ANNE MURUNGA	Branch:		Requested By:	
Address 1:	4427 GREENS CT	Date Completed:	12/11/2024	Update Completed:	
Address 2:		# of Jurisdiction(s):			
City, State Zip	: CENTER VALLEY, PA	# of Parcel(s):	1		

## **Notes**

CODE VIOLATIONS Per Upper Saucon Township Department of Zoning there is an Open Code Violation cases on this property.

Please refer to the attached document of this property.

Collector: Upper Saucon Township

Payable: 5500 Camp Meeting Road, Center Valley, PA 18034

Business# 610-282-1171

PERMITS Per Upper Saucon Township Department of Building there is an Open permit on this property. Please refer to

the attached document of this property.

Collector: Upper Saucon Township

Payable: 5500 Camp Meeting Road, Center Valley, PA 18034

Business# 610-282-1171

SPECIAL ASSESSMENTS Per Upper Saucon Township Department of Finance there are no Special Assessments/liens on the property.

Collector: Upper Saucon Township

Payable: 5500 Camp Meeting Road, Center Valley, PA 18034

Business# 610-282-1171

DEMOLITION NO

UTILITIES Water/Sewer

Account #: NA Amount : NA Payment status:NA Good Thru: NA Account Active: NA Status: PVT-Lienable

Collector: Upper Saucon Township

Payable: 4966 PA-378, Bethlehem, PA 18015

Business# 610-282-1171

UNABLE TO PROVIDE INFORMATION TO THIRD PARTIES. HOMEOWNERS AUTHORIZATION

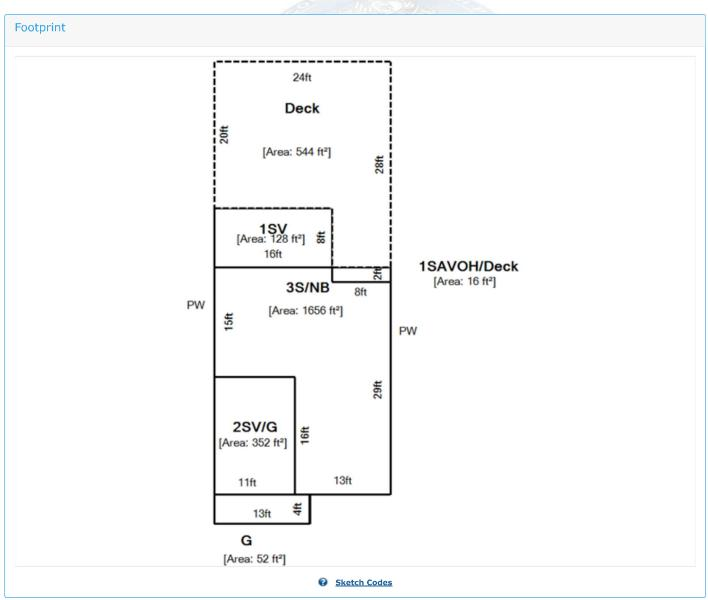
REQUIRED.

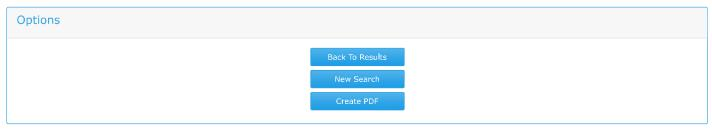
Garbage:

GARBAGE PRIVATE HAULER WITH LIEN STATUS AND BALANCE UNKNOWN.

# County of Lehigh Online Records Access Property Details

Street View	





# Property Overview 2024 Owner Name MURUNGA ANNE Owner Address 4427 GREENS CT CENTER VALLEY PA 18034 Property Address 4427 GREENS CT

CENTER VALLEY PA 18034		
Parcel Viewer		
<u>View in Parcel Viewer</u>		
Low Number		
4427		
High Number		
4427		
Sub Division		
COUNTRYSIDE		
Tax Authority		
UPPER SAUCON TOWNSHIP		
School District		
SOUTHERN LEHIGH SCHOOL DIS	TRICT	
Parcel Id		
641459862272 1		
Old Parcel Id		
22 K10NE2A 001 032		
Tile		
446103A		
Acres/Dimension		
19.16 X 126.72 IRREG		
Lot Sq Ft		
3214		
Utilities		
PUBLIC WATER/SEWER		
Class		
RESIDENTIAL		
Land Use		
SINGLE FAMILY - ROW		
Living Units		
1		
Zoning		
R-3		
Homestead Act 72		
Application Approved and Enrolled	d - 07/19/2005. Automatically Enrolled under	Act 1 of 2006 as of 1/1/2007.
Preferential Land Act		
NO		
Agricultural Easement		
NO		
Assessment Base Year		
2013		
Total Assessment		
Exempt Land Exempt Building Taxable Land Taxable Building Total Taxable Total		0 0 13,100 163,000 176,100 176,100
Estimated Taxes		,
	Mills	Estimated Taxes
County	3.780000	\$ 665.66
School	17.259500	\$ 3,039.40
Municipality	1.645100	\$ 289.70

Total \$3,994.76
Tax calculations do not reflect any reduction received due to enrollment in Homestead Act 72

Bill Number

2204256

LC\_PropertyAddress

4427 GREENS CT CENTER VALLEY PA 18034

Basic Residential Profile

Type of Residence

SINGLE FAMILY - ROW

**Number of Stories** 

3 STORY

**Type of Construction** 

ALUMINIUM/VINYL

**Type of Basement** 

NO

Type of Heating/Cooling

CENTRAL AIR

**Type of Garage** 

ATTACHED ONE CAR

**Number of Full Bathrooms** 

2

**Number of Half Bathrooms** 

1

**Fireplaces** 

\_

**Square Feet** 

2152

**Year Built** 

2003

Pool

NO POOL

**Implement Buildings** 

NO IMPLEMENT BLDG

Residential Profile Data With No Influence on Assessment Value

**Total Rooms** 

7

**Number of Bedrooms** 

3

**Family Rooms** 

1

C =	PS	Нί	ict	0	~/

Sale Date	Owner Name	Document Id	Sale Price
09/2003	MURUNGA ANNE	7122618	\$ 198,225
05/2003	NVR INC	7092407	\$ 246,000
04/2002	UPPER SAUCON DEVELOPMENT LP	7005871	\$ 1
12/2001	UPPER SAUCON DEVELOPMENT LP	1705/0612	\$ 10
02/1992	COUNTRYSIDE DEVELOPMENT GROUP INC	1482/0930	\$ 70,000

# Right-to-Know Request

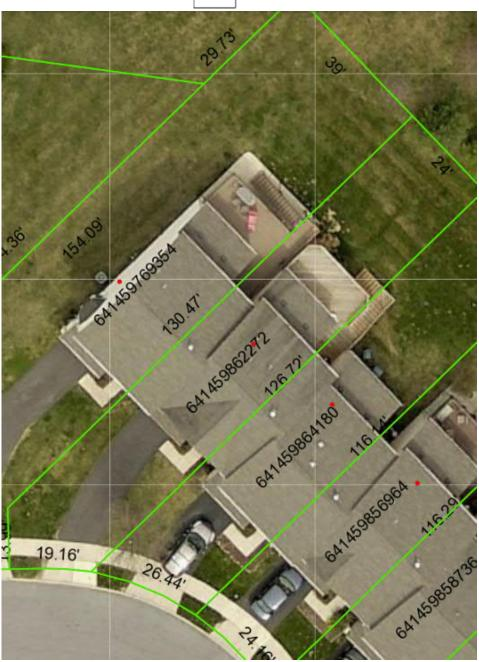
From Patricia Lang <plang@uppersaucon.org>

## Good Morning,

Your request for information related to property addressed as 4427 Greens Court was forwarded to me for response. Your requests include the following (responses in red):

- 1. Open/Pending/Expired Permits or fees due The only permits issued for work at this address are associated with the original construction of the townhouse by the original builder/developer. The permit specifically indicates that the structure did NOT include a deck. As can be seen in the 2015 aerial view below, there is now a deck which has been there since at least 2015. The adjacent property (4423) obtained a permit to construct their deck in 2005 but there are no records in our files that suggest the deck at 4427 was ever permitted. (See response below)
- 2. Open Code Violation or fines due as a result of the record search required to respond to this request, the Township has become aware that it appears as though a deck was added to the property without application for or issuance of any permits. The Township has NOT cited the property owner for this apparent violation.
- 3. Unrecorded liens/fines/ special assessments the Township is unaware of any such encumbrances on the property as there is no such information in our files





Trisha Lang Director of Community Development Upper Saucon Township, Lehigh County 5500 Camp Meeting Road Center Valley, PA 18034

Phone: 610-282-1171 Fax: 610-282-3557

e-mail: plang@uppersaucon.org